LOGOS

logosproperty.com

Operational Compliance Monitoring and Reporting Program

Moorebank Intermodal Precinct- West Precinct Stage 2






Moorebank Intermodal Precinct – West Precinct Stage 2

SSD 7709

Operational Compliance Monitoring and Reporting Program



Author Details	Qualifications and Experience
	LLB (in progress: expected completion 2023)
	has 6+ years' experience in compliance reporting across works on the Moorebank Intermodal Precinct.
	BSc, DipEnvStud, MSc
	has 30+ years as an environmental scientist, and project manager and director in the water, transport, energy, communications, industrial and other sectors, both in Australia and internationally.

REVISIONS

Revision	Date	Description	Prepared by	Approved by
01	02/06/2023	Draft for client review		
02	10/08/2023	Updated for ER endorsement		
03	22/02/2024	Update tenant details		

Operational Compliance Monitoring and Reporting Program



Moorebank Intermodal Precinct-West Precinct Stage 2

Limitations on use and reliance

Aspect Environmental Pty Ltd has prepared this report solely for the use of the Client and those parties with whom a warranty / end-user agreement or licence has been executed, or with whom an assignment has been agreed. Should any third party wish to use or rely upon the contents of the report, written approval must be sought from Aspect Environmental Pty Ltd; a charge may be levied against such approval.

Aspect Environmental Pty Ltd accepts no responsibility or liability for:

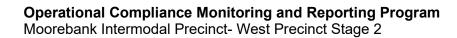
- a) the consequences of this document being used for any purpose or project other than for which it was commissioned, and
- b) the use of, or reliance on, this document by any third party with whom an agreement has not been formally executed. The work undertaken to provide the basis of this report comprised a study of available documented information from a variety of sources (including the Client).

Should additional information become available which may affect the opinions expressed in this report, Aspect Environmental Pty Ltd reserves the right to review such information and, if warranted, to modify the opinions accordingly.

logosproperty.com

© Copyright 2024 LOGOS Investment Management Pty Limited. The concepts and information contained in this document are the property of LOGOS. Use or copying of this document in whole or in part without the written permission of LOGOS constitutes an infringement of copyright.

Limitation: This report has been prepared on behalf of, and for the exclusive use of LOGOS' Client, and is subject to, and issued in accordance with, the provisions of the contract between LOGOS and the Client. LOGOS accepts no liability or responsibility whatsoever for, or in respect of, any use of, or reliance upon, this report by any third party.





Acronyms and Definitions

Acronym / Term	Meaning
CoC	Conditions of Consent
CRPAR	Compliance Reporting Post Approval Requirements
DCCEEW	Department of Climate Change, Energy, the Environment and Water (formerly DotEE)
DPE	NSW Department of Planning and Environment (formerly the Department of Planning, Industry and Environment)
DPHI	NSW Department of Planning, Housing and Infrastructure (formerly DPE)
DotEE	Department of the Environment and Energy
EPBC Act	Environment Protection and Biodiversity Conservation Act 1999
IMEX	Import/Export
IMT	Intermodal Terminal
IPC	NSW Independent Planning Commission
MPE	Moorebank Precinct East
MPW	Moorebank Precinct West
OCMRP	Operational Compliance Monitoring and Reporting Program
SSD	State Significant Development
SSFL	Southern Sydney Freight Line
TEUs	Twenty-foot equivalent units

Та	ble of Contents	
Acı	ronyms and Definitions	3
1.	Introduction	5
2.	Development Description	6
2.1	Site Location	6
2.2	2. MPW Stage 2 Approvals	10
2.3	8. MPW Stage 2 Operational Activities	10
3.	Compliance Monitoring and Reporting Program Requirements	12
4.	Compliance Monitoring and Reporting Schedule	13
5.	Compliance Monitoring and Reporting Table	14
Ap	pendix A SSD 7709 Compliance Tracking Table	15
Lis	st of Tables	
Tal	ble 2-1: Warehousing tenants in the Development ble 4-1: Operational compliance reporting frequency ble 5-1: Compliance status description (CRPAR 2018)	11 13 14
Lis	st of Figures	
_	gure 2-1: MPW 2 operational site location gure 2-2 MPW Stage 2 development layout	7 9

Appendices

Appendix A SSD 7709 Compliance Tracking Table



1. Introduction

This Operational Compliance Monitoring and Report Program (OCMRP) has been prepared in accordance with condition of consent (CoC) C14 of the consolidated MPW Stage 2 State significant development 7709 (SSD 7709) Development Consent. CoC C14 states that:

No later than six weeks before the date notified for the commencement of construction and operation, a Construction Compliance Monitoring and Reporting Program and Operational Compliance Monitoring and Reporting Program respectively, prepared in accordance with the Compliance Reporting Post Approval Requirements (Department 2018) must be submitted to the Department and the Certifying Authority.

Compliance Reports of the project must be carried out in accordance with the Compliance Reporting Post Approval Requirements (Department 2018).

The Applicant must make each Compliance Report publicly available no later than 60 days after submitting it to the Department and notify the Department and the Certifying Authority in writing at least seven days before this is done.

The NSW Compliance Reporting Post Approval Requirements (CRPAR) (DPIE, 2018) set out the minimum requirements to be met when preparing compliance monitoring and reporting programs and compliance reports pursuant to CoC. These requirements apply to State significant projects where compliance monitoring and reporting is required by the CoC. Compliance reporting enables:

- All requirements in the CoC to be identified and the approach for assessing compliance to be considered, and where possible, documented
- The development's performance in terms of compliance with CoC to be evaluated, monitored and communicated
- The reporting obligations required by the CoC to be met
- Opportunities for improvement to be identified and adopted where appropriate.

These requirements do not replace the obligation to comply with specific requirements of the CoC in respect of compliance monitoring and reporting. If there is any inconsistency between the requirements of a CoC and the requirements in this document, the CoC prevail.



2. Development Description

2.1. Site Location

The MPW Stage 2 Site is located on Moorebank Avenue, in the Liverpool local government area in New South Wales, approximately 27km south-west of the Sydney central business district and approximately 26km west of Port Botany.

The Site is generally described as the land immediately to the west of Moorebank Avenue and to the north of the East Hills passenger rail line, South of the M5 and east of the Georges River.

The Site location and overview are shown in Figure 2-1 and the indicative site layout areas are shown in Figure 2-2.

Figure 2-1: MPW 2 operational site location



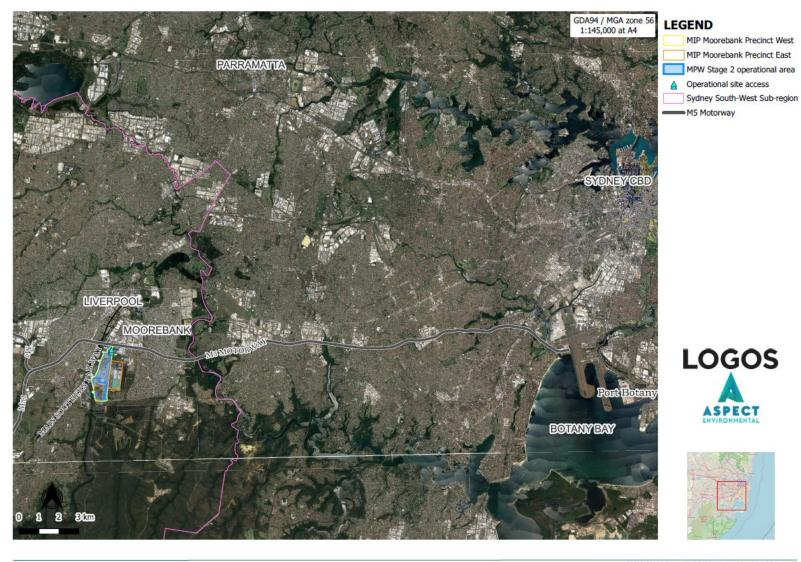
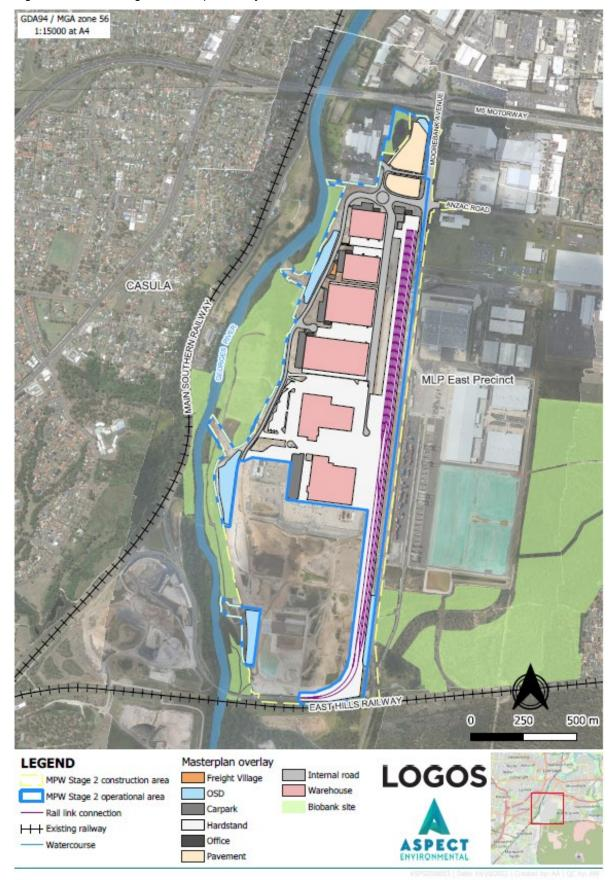




Figure 2-2 MPW Stage 2 development layout





2.2. MPW Stage 2 Approvals

The Development is being undertaken in accordance with the following approvals:

- MPW EPBC (EPBC 2011/6086), approved on 27 September 2016 by Department of Climate Change, Energy, the Environment and Water (DCCEEW) (formerly Department of the Environment and Energy (DotEE))
- Consolidated MPW Stage 2 (SSD 7709) Development Consent (SSD 7709), approved on 11 November 2019 by NSW Independent Planning Commission (IPC); reissued by the NSW Land & Environment Court on 24 December 2021
- MPW Stage 2 Modification 1 (SSD 7709 MOD 1), approved on 24 December 2020 by IPC
- MPW Stage 2 Modification 2 (SSD 7709 MOD 2), approved on 30 September 2021 by IPC.

The Development involves:

- The 24/7 operation of an intermodal terminal (IMT) facility to support a container freight throughout volume of 500,000 twenty-foot equivalent units (TEUs) per annum
- Operation of the IMT facility includes operation of the rail link to the Southern Sydney Freight Line (SSFL) and container freight movement by truck to and from the MPE Site
- The 24/7 operation of a warehousing estate on the northern part of the site servicing the IMT facility
- The operation of on-site detention basin, bioretention/biofiltration systems and trunk stormwater drainage for the entire site.

2.3. MPW Stage 2 Operational Activities

The MPW Stage 2 Development involves the operation of the IMT facility, rail link connection and warehousing. The operational activities within the Development are detailed below:

- IMT facility
 - Rail freight Trains would enter the IMT facility using the Rail link. They
 would then be unloaded, with freight distributed through a container flow.
 Empty trains would then be re-loaded with freight containers. Full trains
 would be sent interstate, intrastate or via port shuttle to a Sydney based port
 (e.g. Port Botany) by means of the Rail link and the SSFL.
 - Road freight Trucks would enter the IMT facility at the northern end via the main entrance off Moorebank Avenue or via the internal road if coming from the warehousing area. Trucks would be loaded/unloaded using manual container handling equipment. Once loaded/unloaded, trucks would exit the IMT facility.
 - Inter-precinct freight transfer A portion of freight would be transferred from the IMT facility to the warehousing area within the Development or to the Import/Export (IMEX) terminal on the MPE Site without accessing the broader road network. These containers would be transferred using designated site transfer trucks.



- Rail link connection The Rail link will enable freight trains to connect the IMT facility and travel from both north and south.
- Warehousing Heavy and light vehicles would access the warehouses via the main site access off Moorebank Avenue. Table 2-1 provides a list of warehouses and their respective tenants.
- Freight village (precinct amenities) Vehicles would access the precinct amenities area via the main site access off Moorebank Avenue and the internal road.

Table 2-1: Warehousing tenants in the Development

Warehouse	Tenant	
Warehouse N1	Maersk Logistics & Services Australia Pty Ltd	
Warehouse N2	Sydney Tools Pty Ltd	
Warehouse N3	TBA	
Warehouse N4	TBA	
Warehouse 5	Woolworths- Moorebank Regional Distribution Centre (MoRDC)	
Warehouse 6	Woolworths- Moorebank National Distribution Centre (MoNDC)	



3. Compliance Monitoring and Reporting Program Requirements

This OCMRP has been prepared in accordance with CRPAR (June 2018) as required by CoC C14.

Compliance monitoring and reporting for the Development comprises:

- A compliance monitoring and reporting schedule
- · Compliance tables identifying the:
 - requirements of the CoC for each phase of the development
 - monitoring methodology used to assess compliance for each compliance requirement
 - type and nature of the data/evidence to be collected to demonstrate compliance.



4. Compliance Monitoring and Reporting Schedule

The frequency of submission of compliance reports to the Department of Planning, Housing and Infrastructure (DPHI) (formerly the Department of Planning and Environment) (DPE) must comply with any specific requirements in the CoC. CoC C14 requires annual operational compliance reports for the duration of operations.

The frequency of operational compliance reporting for the MPW Stage 2 Development is outlined in Table 4-1 below.

Table 4-1: Operational compliance reporting frequency

Compliance Report	Phase	Timing	Frequency
Pre-operational compliance report	Pre-operations	Date to be advised once date of commencement of operations is notified	Single report only
Operational compliance report	Operation	Date to be advised once date of commencement of operations is notified	At intervals, no greater than 52 weeks from the date of commencement of operation
Post-Decommissioning Compliance Report	Decommissioning	Report to be submitted to the Planning Secretary within 12 weeks of completion of decommissioning	Single report only

In accordance with CoC C14, operational compliance reports will be submitted to DPHI within 60 days of the completion of the reporting period.



5. Compliance Monitoring and Reporting Table

This OCMRP contains a compliance table that:

- Identifies the requirements for all CoC that must be complied with during each phase of the development, referred to as a "compliance requirement"
- Sets out the compliance monitoring methodology to be used to assess compliance with each compliance requirement
- Sets out the type of data/ evidence that is to be collected to assess whether compliance has been achieved.

The compliance table has been developed to reflect the project phase. Appendix A contains all requirements from the CoC, including:

- Part A Administrative Conditions
- Part B Key Environmental Issues
- Part C Environmental Management, Reporting and Auditing.

The compliance table includes the following information for each compliance requirement:

- A unique identification number
- The compliance requirement to be complied with
- The phase of the development to which the compliance requirement applies
- The proposed monitoring methodology for each compliance requirement
- The evidence to be collected to assess compliance with each compliance requirement.

The status of each compliance requirement will be determined using the descriptors in Table 5-1 below.

Table 5-1: Compliance status description (CRPAR 2018)

Status	Description
Compliant The proponent has collected sufficient verifiable evidence to demonst elements of the requirement have been complied with.	
Non-compliant	The proponent has identified a non-compliance with one or more element of the requirement.
Not triggered	A requirement has an activation or timing trigger that has not been met at the phase of the development when the compliance assessment is undertaken, therefore an assessment of compliance is not relevant.





Appendix A SSD 7709 Compliance Tracking Table

Approval	Condition	Timing	Monitoring methodology	Evidence and comments	Compliance Status
	Requirement				Compliant
Part A Admi					Non-Compliant
	Obligation to Minimise Harm to the Environment	A - 11 E	ID-31-34-shared and add the Same of the Same	Tour to a series and the	Not Triggered
A1	In addition to meeting the specific performance measures and criteria in this consent, all reasonable and feasible measures must be implemented to prevent, and if prevention is not reasonable and feasible,	At all times	Daily site observations and weekly site inspection to confirm integrity of environmental mitigation controls.	Site inspection records.	
	minimise, any material harm to the environment that may result from the construction and operation of the		magnity of officering magazon controls.	Records of inductions and toolbox meetings (e.g. training records,	
	development, and any rehabilitation required under this consent.		Incorporation of environmental awareness into site induction	dated items list from toolbox talk.	
			procedures and toolbox talks.	Copies of incident notifications (e.g. spill notices) and action items	
			Review of incident and near miss reports for preventative action	in near miss and incident report forms.	
			and opportunities for improvement.		
	Compliance				
A2	The Applicant must ensure that all of its employees, contractors (and their sub-contractors) are made aware of, and are instructed to comply with, the conditions of this consent relevant to activities they carry out in	Construction and operation	Confirm OEMP references Conditions of Consent (CoC) requirements.	Copy of approved OEMP.	
	respect of the development.	орегация	requirements.	Site induction/ toolbox talk/ training records.	
			Review of training/ induction/ toolbox talk material.		
				Closeout verification of audit/ ER recommendations.	
Δ3	Terms of Consent The development may only be carried out:	At all times	Review of independent audit findings.	Copy of completed Independent Audits.	
~~	(a) in compliance with the conditions of this consent;	, wan unies	notion of independent addit indings.	copy of completed independent Addits.	
	(b) in accordance with all written directions of the Planning Secretary;		Compliance Monitoring and Reporting.	Copy of internal inspections.	
	(c) in accordance with the EIS, Response to Submissions (RtS) and Consolidated assessment clarification responses; and			Copy of compliance reports.	
	(d) in accordance with the management and mitigation measures in Appendix 2.			Copy of compliance reports.	
A4	Consistent with the requirements in this consent, the Planning Secretary may make written directions to the	At all times	Review of any directions issued by the Secretary.	Correspondence containing written direction(s) from Secretary.	
	Applicant in relation to:				
	(a) the content of any strategy, study, system, plan, program, review, audit, notification, report or correspondence submitted under or otherwise made in relation to this consent, including those that are			Correspondence demonstrating direction closeout.	
	required to be, and have been, approved by the Planning Secretary; and				
	(b) the implementation				
Δ5	The conditions of this consent and directions of the Planning Secretary prevail to the extent of any	At all times	For reference.	For reference.	
7.0	inconsistency, ambiguity or conflict between them and a document listed in Conditions A3(c) – (d). In the	, wan amoo	1 01 1010101100	i or relationed.	
	event of an inconsistency, ambiguity or conflict between any of the documents listed in Conditions A3(c) – (d),				
	the most recent document prevails to the extent of the inconsistency, ambiguity or conflict. Note: For the purposes of this condition, there will be an inconsistency between documents if it is not possible				
	to comply with both documents, or in the case of a condition of consent or direction of the Planning Secretary,				
	and a document, if it is not possible to comply with both the condition or direction, and the document.				
	Limits of Consent				
A6	This consent lapses five years after the date from which it operates, unless the development has physically	At all times	Confirm physical commencement of development within five years	Record date of commencement of works on site.	
	commenced on the land to which the consent applies before that date.		of consent.		
A7	Only VENM, ENM, or other imported fill material approved in writing by Environment Protection Authority	At all times	Not applicable. This OCMRP relates to operations only.	Not applicable. This OCMRP relates to operations only.	
	(EPA) is to be placed on the site.				
A8	The total volume of uncompacted fill to be imported must not exceed 1,600,000 m3.	At all times	Not applicable. This OCMRP relates to operations only.	Not applicable. This OCMRP relates to operations only.	
Δ9	Importation of imported fill must not exceed a total of 15,000 m3 of material per day across this development	At all times	Not applicable. This OCMRP relates to operations only.	Not applicable. This OCMRP relates to operations only.	
A	and MPE Stage 2 (SSD 7628) on the same day.	, wan unles	The tapplicable. This obtain Telates to operations only.	Trocapphoable. This Colvint Telates to operations only.	
A10	No construction (including clearing and maintenance access) is permitted within the riparian corridor except for that identified on the revised drawings approved under Condition B2 and activities associated with	Construction	Not applicable. This OCMRP relates to operations only.	Not applicable. This OCMRP relates to operations only.	
	for that identified on the revised drawings approved under Condition B2 and activities associated with vegetation and stormwater management.				
A11	No works in the riparian corridor outside the site are permitted under this approval.	At all times	Not applicable. This OCMRP relates to operations only.	Not applicable. This OCMRP relates to operations only.	
	Note: DPI (Lands) must be consulted on design, approvals and licensing for any works on Crown land for the				
	purposes of discharging stormwater from the site (including scour protection/ erosion control).				

A12	No works are permitted by the Applicant within the RMS (M5 Motorway) land and no impact is permitted on Roads and Maritime drainage infrastructure system or on adjoining Roads and Maritime assets, without the consent of the RMS and M5 Motorway Operator (Interlink).	At all times	Monitor implementation of the CEMP and sub-plans during regular weekly inspections, fortnightly Environmental Representative (ER) inspections and ongoing compliance tracking and reporting. Confirm consent from Roads and Maritime Services (RMS) and M5 Motorway Operator (Interlink) is in place prior to works commencing on RMS (M5 Motorway) land - if undertaken/ required.	Weekly site inspection records, photographic record, ER reports and compliance reporting. If triggered a copy of consent from RMS and M5 Motorway Operator (Interlink).
A13	The container freight throughput for MPW must not exceed 500,000 TEU p.a.	Operation	Maintain records of container freight throughput.	Records of container freight throughput.
A14	Containers that are transferred between the site and Port Botany must be transferred by rail, unless there is planned track maintenance or where unforeseen circumstances have occurred (e.g. an incident, breakdown, derailment or emergency maintenance on the rail line).	Operation	Maintain records of any containers transferred between the Site and Port Botany by rail versus those transferred by road.	Records of container transfer between the Site and Port Botany.
A15	The transfer of containers between Port Botany and the intermodal terminal facility must not commence until the rail connection to the Southern Sydney Freight Line is operational.	Operation	Confirm commencement of SSFL rail connection operations. Confirm container transfer does not commence until SSFL rail connection is operational.	Record commencement date of SSFL rail connection operations. Record commencement date of container transfer.
A15A	The development must not generate more than: (a) 2670 light vehicle movements a day during operation; and (b) 1654 heavy vehicle movements a day during operation.	Operation	Maintain records of light and heavy vehicle movements during operations. Preparation of BTODR.	Records of operational light and heavy vehicle movement. Copy of BTODR for reporting period.
A15B	The applicant must keep accurate records of the number of heavy and light vehicles entering and leaving site each day. These records must be provided to the Planning Secretary upon request, and to the approved traffic auditor upon the trigger events in B120B occurring and prior to the commencement of the Traffic Audit required under condition B120A.	Operation	Confirm records of light and heavy vehicle movements during operations. Demonstrate the collection and provision of these records where trigger event occurs. Preparation of BTODR.	Record of operational light and heavy vehicle movements. Correspondence providing records where triggered by events identified in B120B and B120A. Copy of BTODR for reporting period.
A16	The maximum GFAs for the following uses apply: (a) 215,000m2 for the warehousing and distribution facilities; and (b) 800m2 for the freight village.	Operation	Confirm GFAs for facilities are within limits.	Copy of design documentation identifying GFAs for warehousing and distribution facilities and the freight village.
A16A	Warehousing associated with the development is to be limited to the area identified in the plan titled 'Precinct Modification Plan - Proposed' (Drawing No JR-SK-A-0-9402, Revision H), prepared by Bell Architecture and dated 26 November 2020).	At all times	Not applicable. This OCMRP relates to operations only.	Not applicable. This OCMRP relates to operations only.
A17	The warehousing and distribution facilities must only be used for activities associated with freight using the either the MPE or MPW rail intermodal terminal.	Operation	Confirm uses of warehouses only associated with freight using either the MPE or MPW rail intermodal terminal.	Record of leases/contract and related uses attached to each tenancy/operation.
A18	Notwithstanding Condition A17, movements of containers between a rail intermodal terminal on either MPE and MPW site, and a warehouse on either the MPE or MPW site, are permitted where those movements are also approved for MPE.	Operation	Confirm movements between terminals are freight related.	Records of operations/movement of containers between MPE and MPW.
A19	For the avoidance of doubt, nothing in this consent permits: (a) the occupation or use of a warehouse and/or distribution facility on the site before the commencement of operation of either the MPE or MPW rail intermodal terminal; or (b) truck-to-truck movements.	Operation	Confirm no occupation of warehouse/ distribution facility occurs prior to the commencement of operation of either the MPE or MPW rail intermodal terminal. Confirm no truck to truck movements have occurred.	Commencement date of MPE and MPW rail intermodal terminal operations. Records of warehouse and/or distribution facility occupation or use. Contractor confirmation that no truck-to truck movements have occurred.
A20	Freight village tenants and occupations are restricted to those activities that provide: (a) ancillary support for the development, its tenants, worker population and visitors; (b) a nexus with activities undertaken in relation to the warehouse, logistics functions of the IMT development and/or; (c) provide aligned services to the intermodal functions.	Operation	Confirm uses of tenancies / occupations are related to intermodal operations / activities.	Records of tenancy leases, uses, operations and activities and checks.
A21	Access for People With a Disability The siting, design and construction of premises available to the public are to ensure an appropriate level of accessibility so that all people can enter and use these premises. Access is to meet the requirements of the Disability Discrimination Act 1992, relevant Australian Standards and Building Code of Australia (BCA).	Prior to construction	Not applicable. This OCMRP relates to operations only.	Not applicable. This OCMRP relates to operations only.
A22	Demolition All demolition must be carried out in accordance with Australian Standard AS 2601-2001 The Demolition of Structures (Standards Australia, 2001).	Prior to demolition	Not applicable. This OCMRP relates to operations only.	Not applicable. This OCMRP relates to operations only.
	Structural Adequacy			

A23	All new buildings and structures, and any alterations or additions to existing buildings and structures, that are part of the development, must be designed and constructed in accordance with the relevant requirements of the BCA. Note: - Under Part 4A of the EP&A Act, the Applicant is required to obtain construction and occupation certificates for the proposed building works. - Part 8 of the EP&A Regulation sets out the requirements for the certification of the development. External Walls and Cladding The external walls of all buildings including additions to existing buildings must comply with the relevant requirements of the BCA.	Construction	Not applicable. This OCMRP relates to operations only. Confirm alignment of external walls comply with BCA requirements.	Not applicable. This OCMRP relates to operations only. Issued occupation certificates.
A25	Before the issue of a Construction Certificate and an Occupation Certificate, the Applicant must provide the Certifying Authority with documented evidence that the products and systems proposed for use or used in the construction of external walls including finishes and claddings such as synthetic or aluminium composite panels comply with the requirements of the BCA.	Construction	Confirm submission of the work plans and statements of compliance to the Certifier. Confirm submission occurs prior to issue of occupation certificate.	Correspondence to the Certifier submitting work plans and statements of compliance attached. Issued occupation certificates.
A26	The Applicant must provide a copy of the documentation given to the Certifying Authority under Condition A25 to the Planning Secretary within seven days after the Certifying Authority accepts it.	Within 7 days of certifier acceptance	Confirm submission of the work plans and statements of compliance to the Certifier. Confirm certifier has accepted the required documentation. Confirm submission of documentation to the Planning Secretary with seven days of Certifier acceptance.	Correspondence to the Certifier submitting work plans and statements of compliance. Correspondence demonstrating certifier acceptance of documentation. Correspondence to the Planning Secretary submitting
				documentation.
	Applicability of Guidelines			
A27	References in the conditions of this consent to any guideline, protocol, Australian Standard or policy are to such guidelines, protocols, Standards or policies in the form they are in as at the date of this consent. However, consistent with the conditions of this consent and without altering any limits or criteria in this consent, the Planning Secretary may, when issuing directions under this consent in respect of ongoing monitoring and management obligations, require compliance with an updated or revised version of such a guideline, protocol, Standard or policy, or a replacement of them.	At all times	Review of any issued directions from the Secretary. Review of legal requirements register to demonstrate awareness and currency of obligations and link to implementation method (e.g. through CEMP/OEMP documentation).	Copies of Secretary's directions that require compliance with an updated or revised version of a guideline, protocol, Standard or policy or a replacement of them. Up to date legal requirements register. Updated site documentation reflecting adoption of updated obligation. Demonstrated in revision/version control information within documents.
	Evidence of Consultation			
A28	Where conditions of this consent require consultation with an identified party, the Applicant must: (a) consult with the relevant party prior to submitting the subject document to the Planning Secretary for approval; and (b) provide details of the consultation undertaken in the document submitted to the Planning Secretary including: (i) the outcome of that consultation, matters resolved and unresolved (and the justification for matters remaining unresolved); and (ii) details of any disagreement remaining between the party consulted and the Applicant and how the Applicant has addressed the matters not resolved.	At all times	Review of consultation record within relevant consent documentation.	Documented consultation within relevant documents.
	Community Consultative Committee			
A29	Before the commencement of construction, a Community Consultative Committee (CCC) must be established for the development in accordance with the Department's Community Consultative Committee Guidelines: State Significant Projects (2019). The CCC must begin to exercise functions in accordance with such Guidelines before the commencement of construction and continue to do so for the duration of construction, upgrading and operation and for at least six months following the completion of decommissioning.	Prior to Construction, Construction, Upgrading, Operations and at least 6 months following the completion of decommissioning.	Confirm suitably qualified person available to setup and manage committee. Review of Department's Community Consultative Committee Guidelines: State Significant Projects (2019). Confirm CCC formation and commencement of functions prior to construction commencing.	Record of qualifications of qualified person managing CCC formation Documentation - CCC meeting minutes.
A30	The Planning Secretary may consider a request to expand an existing MPW or MPE CCC to cover the development and to satisfy Condition A29. Community Communication	At all times	For reference.	For reference.
	Community Communication			

A31	A Community Communication Strategy must be prepared and submitted to the Planning Secretary for approval no later than one month before the commencement of construction. The Community Communication Strategy is to provide mechanisms to facilitate communication between the Applicant, the Council(s) and the community (including adjoining affected landowners and businesses, and others directly impacted by the development). The Community Communication Strategy must: (a) assign a central contact person to keep the nearby sensitive receivers regularly informed throughout the development; (b) detail the mechanisms for regularly consulting with the local community throughout the development, such as holding regular meetings to inform the community of the progress of the development and report on environmental monitoring results; (c) detail a procedure for consulting with nearby sensitive receivers to schedule high noise generating works, vibration intensive activities or manage traffic disruptions; (d) include contact details for key community groups, relevant regulatory authorities, Registered Aboriginal Parties and other interested stakeholders; and (e) include a complaints procedure for recording, responding to and managing complaints, including: (i) email, toll-free telephone number and postal addresses for receiving complaints, including: (ii) advertising the contact details for complaints before and during operation, via the local newspaper and through on-site signage, (iii) a complaints register to record the date, time and nature of the complaint, details of the complainant and any actions taken to address the complaint, and (iv) procedures for the resolution of any disputes that may arise during the course of the development.	1 month prior to commencement of construction	Confirm the preparation and submission of the CCS to the Planning Secretary. Confirm submission date is at least 1 month prior to the proposed construction commencement date.	Copy of the submission correspondence of the CCS to the Secretary. Copy of correspondence from the Secretary identifying approval of the CCS.	
A32	The Applicant must: (a) not commence Construction until the Community Communication Strategy has been approved by the Planning Secretary. (b) implement for the Community Communication Strategy for the duration of construction and for 12 months following the commencement of operation.	Prior to construction and 12 months following commencement of operation	Confirm the commencement date of construction. Confirm CCS approval date from the Secretary.	Copy of correspondence from the Secretary identifying approval of the CCS.	
	Environmental Representative				
A33	Works must not commence until an Environmental Representative (ER) has been approved by the Planning Secretary and engaged by the Applicant.	Prior to construction	Not applicable. This OCMRP relates to operations only.	Not applicable. This OCMRP relates to operations only.	
A34	The Planning Secretary's approval of an ER must be sought no later than one month before the commencement of works, or within another timeframe agreed with the Planning Secretary.	1 month prior to construction	Not applicable. This OCMRP relates to operations only.	Not applicable. This OCMRP relates to operations only.	
A35	The proposed ER must be a suitably qualified and experienced person who was not involved in the preparation of the EIS, Response to Submissions and any other supporting information submitted as part of applications for either MPW or MPE, and is independent of the construction and design personnel for the project and those involved in delivery of it. Note: Should the requirements of the conditions of this consent be satisfied, an ER approved for MPE and MPW development may also be considered for approval for the development.	At all times	Confirm suitably (independence from MPW/MPE), qualifications and experience of ER.	Record of qualifications and experience of ER.	
A36	The Applicant may engage more than one ER for the development, in which case the functions to be exercised by an ER under the terms of this approval may be carried out by any ER that is approved by the Planning Secretary for the purposes of the development.	1 month prior to construction	Not applicable. This OCMRP relates to operations only.	Not applicable. This OCMRP relates to operations only.	
A37	For the duration of the works until 6 months after the commencement of operation (or staged operation), or as agreed with the Planning Secretary, the approved ER must: (a) receive and respond to communication from the Planning Secretary in relation to the environmental performance of the development; (b) consider and inform the Planning Secretary on matters specified in the terms of this consent; (c) consider and recommend to the Applicant any improvements that may be made to work practices to avoid or minimise adverse impact to the environment and to the community; (d) review documents required under this consent and any other documents that are identified by the Planning Secretary, to ensure they are consistent with requirements in or under this consent and if so: (i) make a written statement to this effect before submission of such documents to the Planning Secretary (if	Construction and 6 months after operations commence	Confirm communication of these requirements to the ER and confirm these requirements are included in the ER's scope of works and contract.	Copy of ER's scope of works and contract. Copies of ER monthly reports. Copies of ER report submission evidence through to 6 months post commencement of operations. Record operations commencement date.	

	are required to be submitted to the Planning Secretary/ Department for information or are not required to be submitted to the Planning Secretary/ Department); (e) regularly monitor the implementation of the documents required under this consent to ensure implementation is being carried out in accordance with the document and the terms of this consent; (f) as may be requested by the Planning Secretary, help plan, attend or undertake audits of the development commissioned by the Department including scoping audits, programming audits, briefings, and site visits, but not Independent Audits required under Condition C18 of this consent; (g) as may be requested by the Planning Secretary, assist the Department in the resolution of community complaints; and (h) assess the impacts of minor ancillary facilities comprising lunch sheds, office sheds and portable toilet facilities as required by Condition A40 of this consent; (f) consider any minor amendments to be made to the CEMP or CEMP sub-plans that require updating, or amendments of an administrative nature, and are consistent with the conditions of this consent and the most recent version of the CEMP or CEMP sub-plan approved by the Planning Secretary, and if satisfied that such an amendment is necessary, approve the minor amendment; and (f) prepare and submit to the Planning Secretary and other relevant regulatory agencies, for information, an Environmental Representative Monthly Report providing the information set out in the Department's Environmental Representative Monthly Report providing the information set out in the Department's Environmental Representative Monthly Report must be submitted within seven calendar days following the end of each month for the duration of the ER's engagement for the development, or as otherwise agreed with the Planning Secretary.				
A38	The Applicant must provide all documentation requested by the ER in order for the ER to perform their functions specified in Condition A37 (including preparation of the ER monthly report), as well as: (a) the complaints register (to be provided on a monthly basis); and (b) a copy of any assessment carried out by the Applicant of whether proposed work is consistent with the consent (which must be provided to the ER before the commencement of the subject work).	At all times	Confirm ER is provided with documentation requested. Review ER meeting minutes.	Record of correspondence with ER. Copies of ER meeting minutes. Record of ER review and response. Copy of the complaints register (available on the project web-site.)	
A39	The Planning Secretary may at any time commission an audit of an ER's exercise of its functions under Condition C20. The Applicant must: (a) facilitate and assist the Planning Secretary in any such audit; and (b) make it a term of their engagement of an ER that the ER facilitate and assist the Planning Secretary in any such audit.	At all times	For reference.	Copy of audit report, where relevant.	
A40	Minor Facilities Minor ancillary facilities, including lunch sheds, office sheds, portable toilet facilities, and the like, can be established where they satisfy the following criteria: (a) are located within the construction boundary; and (b) have been assessed by the ER to have: (f) minimal amenity impacts to surrounding residences and businesses, after consideration of matters such as compiliance with the Interim Construction Noise Guideline (DECC, 2009), traffic and access impacts, dust and odour impacts, and visual (including light spill) impacts, and (ii) minimal environmental impact with respect to waste management and flooding, and (iii) no impacts on biodiversity, soil and water, and heritage items beyond those already approved under other terms of this approval.	Construction	Not applicable. This OCMRP relates to operations only.	Not applicable. This OCMRP relates to operations only.	
	Submitting, Staging, Combining and Updating Strategies, Plans or Programs				
A41	Unless stated otherwise, the Applicant must submit strategies, plans and programs required under this consent to the Planning Secretary at least one month prior to commencement of construction or operation.	1 month prior to construction or operation	Confirm commencement date of construction and operation. Confirm submission date of strategies, plans and programs is at least 1 month prior to the proposed construction or operation commencement date.	Copy of the submission correspondence to the Secretary. Copy of correspondence from the Secretary identifying receipt of strategy, plan or program.	
A42	Unless stated otherwise in this consent, the Applicant with the approval of the Planning Secretary may: (a) prepare and submit any strategy, plan or program required by this consent as part of the construction or operational environmental management plan on a staged basis; (b) combine any strategy, plan or program required by this consent (if a clear relationship is demonstrated between the strategies, plans or programs that are proposed to be combined); and (c) update any strategy, plan or program required by this consent (to ensure the strategies, plans and programs required under this consent are updated on a regular basis and incorporate additional measures or amendments to improve the environmental performance of the development). Note: Documents that cannot be staged include Development Layout Drawings required under Condition B2, and Stormwater Design Development Report and Revised Stormwater System Design Drawings and supporting documentation required under Condition B4, and Site Audit Statement required under Condition B169.	At all times	Review of applicability of staging, combining or updating strategies, plans and programs to scope of works being undertaken and comparison to approved scope and performance/documentation expectations arising from conditions of consent (i.e. preparation of plans prior to commencement of a phase of works).	Record of application for staging identifying stage and scope; relationship to future stage and trigger for updating. Approval letter from the Secretary. Copy of staged strategies, plans or programs. Copy of updated strategies, plans or programs	
A43	If approved by the Planning Secretary, updated strategies, plans or programs supersede the previous versions of them and must be implemented in accordance with the condition that requires the strategy, plan or program.	At all times	Review of strategies/plans implemented on site to verify currency of documentation and appropriate versions are being applied within the scope of the approved staging.	Review of management plans being applied/implemented on site.	

	Staging of Construction				
Δ44	Prior to the commencement of construction, a Staging Report must be submitted to the Planning Secretary for	Prior to	Not applicable. This OCMRP relates to operations only.	Not applicable. This OCMRP relates to operations only.	
		construction	Totaphicusic. The commit relact to operations only.	Totaleginable: This Sound Totaleg to Operation Sound.	
	Prior to the commencement of operation of each warehousing sub-stage, evidence must be provided to the satisfaction of the Planning Secretary that all estate infrastructure, including internal estate roads, bushfire protection infrastructure, utilities, drainage and stormwater quality infrastructure, has been constructed to the extent required to service the sub-stage. Note: These conditions do not relate to staged development within the meaning of section 83B of the EP&A Act.	Prior to operation of warehouse	Prepare and submit to the Secretary evidence that the warehousing sub-stage meets the estate infrastructure requirements. Confirm Secretary satisfaction.	Record of warehouse sub-stage report submission to Secretary. Acceptance letter from Secretary.	
	Notification of Commencement				
	The date of commencement of each of the following phases of the development must be notified to the Department in writing, at least 2 weeks before that date: (a) any work; (b) vegetation clearing required to conduct remediation; (c) remediation; (d) low impact works; (e) construction; (f) operation; (g) cessation of operations; and (h) decommissioning.	2 weeks before commencement of each work phase	Documented written notification of commencement provided to the Department prior to the commencement of each phase. Confirmation of timing compared to commencement.	Copy of written notification to the Department within required timing. Copy of Compliance reporting.	
A47	If the construction, operation or decommissioning of the development is to be staged, the Department must be notified in writing at least 2 weeks before the commencement of each stage, of the date of commencement and the development to be carried out in that stage.	2 weeks before commencement of each stage	Documented written notification of commencement provided to the Department prior to the commencement of each stage. Confirmation of timing compared to commencement.	Copy of written notification to the Department within required timing. Copy of Compliance reporting.	
	Utilities and Public Infrastructure The Applicant must engage a suitably qualified person to prepare a Pre-construction Dilapidation Report prior to the commencement of construction. This report must detail the structural condition of: (a) local public roads likely to be used by the development's construction traffic; (b) local public roads, cycleways, footpaths and utility services likely to be impacted by construction works; and (c) off-site private land or access to off-site private land likely to be impacted by construction works. The report must be submitted to the satisfaction of the Certifying Authority and a copy is to be forwarded to Campbelltown City Council, Liverpool City Council, RMS, any affected private landowner, and the Planning Secretary.	Prior to construction	Not applicable. This OCMRP relates to operations only.	Not applicable. This OCMRP relates to operations only.	
	Before the commencement of construction, the Applicant must consult with the relevant owner and provider of utility services and public infrastructure that are likely to be affected by the development to make suitable arrangements for access to, diversion, protection, support or relocation of the affected utility services and infrastructure.	Prior to construction	Not applicable. This OCMRP relates to operations only.	Not applicable. This OCMRP relates to operations only.	

	Unless the Applicant and the applicable owner/ authority agree otherwise, the Applicant must: (a) repair, or pay the full costs associated with repairing, any utility service or public infrastructure that is damaged by carrying out the development; (b) relocate, or pay the full costs associated with relocating, any utility service or public infrastructure that needs to be relocated as a result of the development (including the road upgrades specified in Table 1); and (c) provide for ongoing maintenance. Note: This condition does not apply to any damage to roads caused as a result of general road usage or otherwise addressed by contributions required by conditions of this consent.	At all times	Not applicable. This OCMRP relates to operations only.	Not applicable. This OCMRP relates to operations only.
	Before the commencement of operation of the development, the Applicant must obtain a Compliance Certificate for water and sewerage infrastructure servicing of the site under section 73 of the Sydney Water Act 1994.	Prior to operation	Confirm compliance certificate obtained.	Copy of compliance certificate issued under Section 73 of the Sydney Water Act 1994.
	Telecommunications			
	Before the issue of an Occupation Certificate for the development, the Applicant is to provide evidence, satisfactory to the Certifying Authority, that arrangements have been made for: (a) the installation of fibre-ready facilities to all individual lots and/ or premises to enable fibre to be readily connected to any premises that is being or may be constructed on those lots; and (b) the provision of fixed-line telecommunications infrastructure in the fibre-ready facilities to all individual lots and/ or premises demonstrated through an agreement with a carrier.	Prior to occupation certificate issue	Document and submit evidence to the Certifying Authority. Confirmation receipt of written agreement with carrier.	Copy of correspondence to the Certifying Authority. Copy of agreement with carrier. Written acceptance by the Certifying Authority.
	The Applicant must demonstrate that the carrier has confirmed in writing they are satisfied that the fibre ready facilities are fit for purpose.	Prior to occupation	Confirmation of written advice from relevant providers.	Copy of written confirmation from each relevant provider.
	Meteorological Monitoring			
	Prior to the commencement of any works, and for the life of the development, the Applicant must ensure that there is a suitable meteorological station operating on the site or within the vicinity of the site that: (a) complies with the requirements in the latest version of EPA's Approved Methods for Sampling of Air Pollutants in New South Wales (DEC, 2016) (as may be updated or replaced from time to time); and (b) is capable of continuous real-time measurement of atmospheric stability category determined by the sigma theta method in accordance with the NSW Noise Policy for Industry (NPI, EPA, 2017) (as may be updated or replaced from time to time).	At all times	Ongoing operation of monitoring station throughout life of development.	Monitoring station results for reporting period.
	Works as Executed Plans			
	All detailed design drawings required to be submitted under this consent must be at or above 50% design completion, with the percentage design stated on the drawings.	At all times	Not applicable. This OCMRP relates to operations only.	Not applicable. This OCMRP relates to operations only.
	Before the issue of the final Occupation Certificate, works-as-executed drawings signed by a registered surveyor confirming that the stormwater drainage (water quality and detention infrastructure), road ways, parking and finished ground levels have been constructed as approved, must be submitted to the Certifying Authority. Development Contributions	Prior to issue of occupation certificate	Confirmation from registered surveyor that stormwater drainage (water quality and detention infrastructure), road ways, parking and finished ground levels have been constructed as approved. Submit works-as-executed drawings to the Certifying Authority.	Copy of works-as-executed drawings. Correspondence confirming submission to Certifying Authority.
A57	Prior to the issue of a Construction Certificate for any part of the development, the Applicant must pay a monetary levy of 1% of the development Capital Investment Value (\$5,330,000) or other amount agreed to by Liverpool City Council for transport, drainage, community facilities, administration and professional and legal fees pursuant to section 7.13(2) of the EP&A Act.	Prior to issue of construction certificate	Not applicable. This OCMRP relates to operations only.	Not applicable. This OCMRP relates to operations only.
	The Applicant must provide all monetary contributions and/ or works-in kind as relevant to the site, in accordance with the Voluntary Planning Agreement entered into between RMS and Qube RE Services (No. 2) Pty Limited in its capacity as the trustee of the Moorebank Industrial Terminals Asset Trust, Moorebank Industrial Terminals Operations Trust and Moorebank Industrial Warehouse Trust and executed on 25 March 2019 (VPA).	At all times	Confirmation that monetary contributions and/ or works in kind provided to RMS as per the Voluntary Planning Agreement.	Records of monetary contributions made in accordance with VPA entered into between RMS and Qube.
AN1	Advisory Notes All licences, permits, approvals and consents as required by law must be obtained and maintained as required for the development. No condition of this consent removes any obligation to obtain, renew or comply with such licences, permits, approvals and consents.	At all times	Review of legal requirements register for the site.	Updated legal requirements register applicable to the site and phase of works (i.e. construction/operation).
	SSD-10431] Note: Notice of Modification - SSD7709 - Clause 97 (1) of the Regulation.	1	1	

SSD-7709-Mod-1 (Building Height Increase). Determined 24/12/2020 SSD-7709-Mod-2. Determined 30/09/2021.

Approval	Condition	Timing	Monitoring Methodology	Evidence and comments	Compliance Status
Compliance	Requirement				Compliant
Part B - Key	Environmental Issues				Non-Compliant
	Development Layout				Not Triggered
B1	Notwithstanding the requirements of Conditions B2 and B4, the Applicant may import and stockpile 160,000m3 of fill prior to finalisation of the Development Layout Drawings, Stormwater Design Development Report, Revised Stormwater System Design Drawings and supporting documentation, provided no vegetation removal is required and fill is stockpiled in previously cleared areas.	Prior to finalisation of drawings and reports	Not applicable. This OCMRP relates to operations only.	Not applicable. This OCMRP relates to operations only.	
B2	Prior to commencement of construction, the Applicant must submit revised Development Layout Drawings to the Planning Secretary for approval. The revised Development Layout Drawings must be at a scale of approximately 1:2000 at A1 showing the key development elements including but not limited to estate infrastructure, internal roads, warehouse and associated carpark footprints, the freight village, intermodal terminal facility including the truck waiting area and emergency truck storage area, rail line and rail line vehicle access roads. The revised Development Layout Drawings must show the site, construction and operational boundaries and demonstrate: (a) provision of a riparian corridor, comprising the following: (i) a buffer zone to the most inland of: *40 metres from the top of bank, as surveyed by a registered surveyor, or *the 19% AEP flood extent, excluding the localised depression at the existing major east-west drainage channel, and (ii) an additional 10 metre extension to the buffer zone established in (I) above, where native vegetation is located on or within 10 metres east of the buffer; (b) the siting of biofiltration/ bioretention areas and OSD basins (with the exception of outlets to the Georges River and associated maintenance access) are outside the riparian corridor and outside the warehouse footprints; (c) no construction or operation works would take place inside biodiversity offset areas; (d) compliance with the landscaped setbacks specified in Condition B63(a) within the warehouse and freight village area and truck waiting area and emergency truck storage area to be developed under MPW Stage 2; (f) a setback of 8 to 12 m has been provided around the north, south and western perimeters of the development area to accommodate fill batter slopes of a maximum of 1V in 4H; (g) a minimum 3 m wide maintenance access has been provided between the fill slopes and the riparian corridor, the ABB site and at the southern end of the development area, where necessary to ensure ongoing maintenanc	Prior to construction	Not applicable. This OCMRP relates to operations only.	Not applicable. This OCMRP relates to operations only.	
B3	(ii) provision of a corridor between Moorebank Avenue and the Georges River for a possible future pedestrian To ensure the site will be developed in an integrated manner and that the whole development will comply with the conditions of this consent, submission of the Development Layout Drawings required by Condition B2 cannot be staged.	At all times	For reference.	For reference.	
	Revised Stormwater System Design				
B4	Prior to the commencement of construction (except to permit an initial stage comprising earthworks on land within 150m west of Moorebank Avenue along its alignment north of the overpass over the rail link), the Applicant must submit a Stormwater Design Development Report and Revised Stormwater System Design Drawings and supporting documentation to the Planning Secretary for approval.	Prior to construction	Not applicable. This OCMRP relates to operations only.	Not applicable. This OCMRP relates to operations only.	
B5	The Stormwater Design Development Report must document how WSUD principles outlined in Condition B9 have been incorporated into the design and operation of the development.	Prior to construction	Not applicable. This OCMRP relates to operations only.	Not applicable. This OCMRP relates to operations only.	
В6	To ensure the site will be developed in an integrated manner and that the whole development will comply with the conditions of this consent, submission of the Stormwater Design Development Report and Revised Stormwater System Design Drawings and supporting documentation required by Condition B4 cannot be staged. Note: Condition B4 allows the Applicant to conduct earthworks on land within 150m west of Moorebank Avenue along its alignment north of the overpass over the rail link prior to submission of these documents.	Prior to construction	Not applicable. This OCMRP relates to operations only.	Not applicable. This OCMRP relates to operations only.	
	Stormwater Design Independent Peer Review				
В7	An Independent Peer Review report must be submitted with the Stormwater Design Development Report and Revised Stormwater System Design Drawings and supporting documentation .	Prior to construction	Not applicable. This OCMRP relates to operations only.	Not applicable. This OCMRP relates to operations only.	

	The review must: (a) include a review of the numerical models used to develop the revised stormwater design; (b) be undertaken by a technical expert, approved by the Planning Secretary, with over 15 years of experience in stormwater, flooding and water quality in NSW, including Water Sensitive Urban Design (WSUD), and not previously involved in preparation of drainage, flooding or hydrological designs or assessments for either MPW or MPE, or construction of either MPW or MPE; and (c) include an assessment of the Revised Stormwater System Design Drawings and supporting documentation against all relevant conditions, stating whether the condition has been satisfied, and comments justifying the position. Note: The revised Stormwater System Design Drawings and supporting documentation will not be accepted until all the conditions have been accepted to the satisfaction of, and justified by, the peer reviewer. Water Sensitive Urban Design	Prior to construction	Not applicable. This OCMRP relates to operations only.	Not applicable. This OCMRP relates to operations only.
В9	The revised stormwater system design, to be detailed in the Stormwater Design Development Report and Revised Stormwater System Design Drawings and supporting documentation, must be consistent with the objectives and principles set out in the NSW Office of Water'S Guidelines for Controlled Activities and incorporate water sensitive urban design principles outlined in relevant Council policies, plans, guidelines and specifications and RMS's Water Sensitive Urban Design Guideline 2017, including: (a) treating stormwater as a resource; (b) mimicking natural processes in the control of stormwater; (c) integrating drainage infrastructure and landscaping; (d) managing water in a sustainable manner through considering the complete water cycle; and (e) considered design, construction and maintenance to minimise impacts on the natural water cycle.	Prior to construction	Not applicable. This OCMRP relates to operations only.	Not applicable. This OCMRP relates to operations only.
	The Applicant must submit revised drawings and supporting documentation to the Planning Secretary for approval, in accordance with the design principles and design criteria listed in Conditions B11 to B22.	Prior to construction	Not applicable. This OCMRP relates to operations only.	Not applicable. This OCMRP relates to operations only.
	Piped Stormwater Drainage and Overland Flow Paths			
	The stormwater system must be designed to: (a) convey flows up to and including the 10% AEP event within the formal piped drainage system, with flows from the 10% AEP to the 1% AEP event conveyed in controlled overland flow paths; and (b) provide adequate overland flow paths in the event of stormwater system blockages and flows in excess of the 1% ARI rainfall event.	Prior to construction	Not applicable. This OCMRP relates to operations only.	Not applicable. This OCMRP relates to operations only.
	On Site Detention			
	On-site detention (OSD) must attenuate peak flows from the development such that both the: (a) 1 in 1 year ARI event post development peak discharge rate is equivalent to the pre-development (undeveloped catchment) 1 in 1 year ARI event; and (b) 1 in 100 year ARI event post development peak discharge rate is equivalent to the pre-development (undeveloped catchment) 1 in 100 year ARI event.	At all times	Provide report that OSD meet these requirements.	Approved Stormwater Design Development Report, and Revised Stormwater System Design Drawings and supporting documentation.
B13	OSD basins must: (a) be visually unobtrusive and sit within the final landform and landscaping; (b) ensure public safety by incorporation of 'safer by design' principles; and (c) have all sides with a maximum batter slope of 1V:4H, except at the OSD outlets.	At all times	Review photographic record of the OSD against final landform and landscape. Confirm review completed against 'safer by design' principles and maximum batter slope.	Approved Stormwater Design Development Report, and Revised Stormwater System Design Drawings and supporting documentation. An approved Urban Design Development Report (UDDR) and Revised Landscape Design Drawings and Revised Architectural Drawings and supporting documentation.
	Stormwater Quality			
B14	All stormwater quality elements are to be modelled in MUSIC as per the NSW MUSIC Modelling Guide.	Prior to construction	Not applicable. This OCMRP relates to operations only.	Not applicable. This OCMRP relates to operations only.
	The stormwater quality infrastructure must comprise rainwater tanks, gross pollutant traps and biofiltration/bioretention systems designed to meet the following criteria compared to a base case if there were no treatment systems in place: (a) reduce the average annual load of total nitrogen by 45%; (b) reduce the average annual load of total phosphorus by 65%; and (c) reduce the average annual load of total suspended solids by 85%.	Prior to construction	Not applicable. This OCMRP relates to operations only.	Not applicable. This OCMRP relates to operations only.

B16	All stormwater quality elements must be installed upstream of OSD basins, unless it can be demonstrated to the satisfaction of the Secretary that biofiltration/bioretention systems within the OSD basins: (a) will not suffer damage from design flows; (b) can be maintained to achieve the water quality criteria; and (c) will have adequate solar access ensuring that all bioretention systems are exposed to sunlight at midday on the winter solstice. This assessment is to include surrounding features of OSD basins, including but not limited to actual building heights and full mature height and size of proposed trees, as per the landscape plans.	Construction	Not applicable. This OCMRP relates to operations only.	Not applicable. This OCMRP relates to operations only.
B17	The area of biofiltration/ bioretention systems is to be at least 1% of the catchment draining to the system, to ensure there is no short-circuiting of the system	Construction	Not applicable. This OCMRP relates to operations only.	Not applicable. This OCMRP relates to operations only.
B18	Bioretention systems which are greater than 1,000 m2 in area, are to be divided into cells with no individual cell greater than 1,000 m2.	Construction	Not applicable. This OCMRP relates to operations only.	Not applicable. This OCMRP relates to operations only.
B19	All filter media used in stormwater treatment measures must: (a) be loamy sand with an appropriately high permeability under compaction and must be free of rubbish, deleterious material, toxicants, declared plants and local weeds, and must not be hydrophobic; (b) have an hydraulic conductivity = 100-300 mm/hr, as measured using the ASTM F1815-06 method; (c) have an organic matter content less than 5% (w/w); and (d) be provided adequate solar access, considering the design and orientation of OSD basins.	Construction	Not applicable. This OCMRP relates to operations only.	Not applicable. This OCMRP relates to operations only.
	Stormwater Outlet Structures			
B20	Discharge of stormwater from the development must not cause scour/ erosion of the banks or bed, or pollution of the Georges River or Anzac Creek. Note: Pollution of waters as defined under section 120 of the POEO Act.	At all times	Periodic visual inspection. Implementation of Stormwater Infrastructure and Operation Maintenance Plan (SIOMP).	Approved Stormwater Design Development Report, and Revised Stormwater System Design Drawings and supporting documentation. Approved SIOMP. Compliance/inspection reports/audit reports.
B21	Outlet structures for the discharge of site stormwater drainage to the Georges River, Anzac Creek, external drainage or natural drainage lines must be constructed of natural materials to minimise erosion, facilitate natural geomorphic processes and include vegetation as necessary (gabion baskets and gabion mattresses are not acceptable).	At all times	Review of As Built Construction Drawings. Implementation of Stormwater Infrastructure and Operation Maintenance Plan (SIOMP).	Approved Stormwater Design Development Report, and Revised Stormwater System Design Drawings and supporting documentation. Approved SIOMP.
B22	Outlet structures must ensure habitat connectivity and wildlife movement is maintained along the Georges River riparian corridor.	At all times	Review of As Built Construction Drawings. Implementation of Stormwater Infrastructure and Operation Maintenance Plan (SIOMP).	Approved Stormwater Design Development Report, and Revised Stormwater System Design Drawings and supporting documentation. Approved SIOMP. Compliance/inspection reports/audit reports.
	Stormwater System Design Drawings			
B23	The Revised Stormwater System Design Drawings and supporting information to be submitted under Condition B4 must include the details specified in Conditions B24 to B28.	Prior to construction	Not applicable. This OCMRP relates to operations only.	Not applicable. This OCMRP relates to operations only.
B24	Drawings must show: (a) all information on a drainage catchment plans and a schedule of stormwater drainage elements (pipe lines and structures). Drainage drawing documentation is to be in accordance with the requirements detailed in Liverpool Council's Development Design Specification "D5 – Stormwater drainage design" clauses D5.22 and D5.24; (b) location and width of controlled overland flow paths; (c) maximum design flow levels to AHD; (d) maintenance access to each on OSD basin; and (e) the integration with MFE Stage 1 and MPE Stage 2 stormwater infrastructure including: (l) stormwater infrastructure on the MPW site that is intended to convey (pipes or overland flow paths) or treat or detain stormwater from MPE Stage 1 and MPE Stage 2, and/ or (ii) drawings demonstrating that stormwater detention and treatment infrastructure has been provided for and approved under MPE Stage 1 and MPE Stage 2 for western draining MPE catchments.	At all times	Confirm drawing review process includes a checklist against these requirements.	Approved Stormwater Design Development Report, and Revised Stormwater System Design Drawings and supporting documentation.

B25	All stormwater quality elements are to be detailed in the drawings including: (a) general arrangement plans at 1:500 and detailed plans as required at 1:200, showing system layout with key features including pipe arrangement with pipe sizes, diversion structure, high flow bypass, pre-treatment system, inlets, outlets, underdrainage, and maintenance vehicular access. The plans must show how the bioretention system will achieve separate cells of a maximum area of 1000 m2 with flow splitting; (b) long and cross sections showing key features and levels including liner (base level of bioretention system), submerged zone level, drainage layer, transition layer, filter surface level, extended detention level, bund/embankment level, and level of detention storage; (c) pipe long sections, including invert levels, pipe sizes; (d) details of key structures including diversion, pre-treatment system (make/model), inlets, outlets; (e) landscape plan including plant species; (f) specification of filter media; and (g) shadow diagrams, including surrounding features of OSD basins, actual building heights and full size of proposed trees, as per the landscape plans.	At all times	Confirm drawing review process includes a checklist against these requirements.	Approved Stormwater Design Development Report, and Revised Stormwater System Design Drawings and supporting documentation.	
B26	Stormwater outlet drawings must show: (a) material type, size, thickness, with accompanying hydraulic calculations demonstrating the achievement of relevant stability thresholds; (b) design arrangement including longitudinal sections, cross sections and typical arrangements; (c) typical arrangements including details of any liners, keying into bed/ banks and filter material; and (d) the tie in with the receiving water normal water level and/ or seasonal low flow levels. Stormwater System Design Supporting Documentation	At all times	Confirm drawing review process includes a checklist against these requirements.	Approved Stormwater Design Development Report, and Revised Stormwater System Design Drawings and supporting documentation.	
B27	As part of the supporting documentation required under Condition B4, the Applicant must document the sequence of construction, including interim drainage solutions, for: (a) the drainage line from MPE to the Georges River; (b) the northern portion of MPW, including infilling, OSD basins, transition of sedimentation basins to OSD basins; and (c) the southern portion of MPW including infilling, OSD basins, transition of sedimentation basins to OSD	Prior to construction	Not applicable. This OCMRP relates to operations only.	Not applicable. This OCMRP relates to operations only.	
B28	As part of the supporting documentation required under Condition B4, outlet structure investigations and design inputs must be submitted to the Planning Secretary, including: (a) subsurface/ geotechnical assessment identifying underlying foundation conditions; (b) hydraulic modelling; (c) hydraulic calculations for stormwater outlet structures demonstrating achievement of relevant stability thresholds; and (d) design specifications including schedule of drainage elements (e.g. rock sizes, and structures).	Prior to construction	Not applicable. This OCMRP relates to operations only.	Not applicable. This OCMRP relates to operations only.	
	Construction Erosion and Sediment Control				
B29	Prior to commencement of construction, the Applicant must prepare a Soil and Water Management Plan ((SWMP) in accordance with the requirements of Managing Urban Stormwater - Soils and Construction Volume 1 (Landcom 2004) and submit it to the Planning Secretary for approval. The SWMP must be certified by a Certified Professional in Erosion and Sediment Control (CPESC) that it is fit for purpose, addresses the constraints posed by site conditions and complies with statutory requirements. The CPESC must have demonstrated experience in the identification, management and mitigation of erosion and sedimentation in dispersive and non-cohesive soils and be approved by the Planning Secretary.	Prior to construction	Not applicable. This OCMRP relates to operations only.	Not applicable. This OCMRP relates to operations only.	
B30	The SWMP must form part of the CEMP required by Condition C2 and, in addition to the general management plan requirements listed in Condition C1, the SWMP must include, but not be limited to: (a) erosion and sediment control hazard assessment that includes: (i) monthly rainfall erosivity, (ii) flooding liability, (iii) topography, (iv) physical and chemical properties of in-situ and imported soil, (v) sensitivity of the receiving environment; (b) management strategies to address the identified erosion and sediment control hazard that consider: (b) statutory and environmental management requirements including: — minimising the extent and duration of land disturbance, — controlling water movement through and from site, — locating sediment basins in areas not subject to local stormwater flooding, — minimising soil erosion, — maximising sediment retention on site, — prompt and progressive stabilisation of disturbed areas, NSW Government 12 Moorebank Intermodal Precinct West - Stage 2 Department of Planning and Environment (SSD 7709) (ii) maintenance of drainage, erosion and sediment control measures to achieve necessary performance standards, (iv) planning for predicted rainfall and winds events and shut down periods; (c) a schedule of construction activities for the development, installation and removal of control measures and temporary and permanent stabilisation works, (d) Erosion and Sediment Control Plans, including:	Prior to construction	Not applicable. This OCMRP relates to operations only.	Not applicable. This OCMRP relates to operations only.	

	(i) existing and proposed contours and drainage pain,				
	(ii) all access points and facilities associated with the development,				
	(iii) limits of disturbance including protected areas and features,				
	(iv) extent of earthworks,				
	(v) areas of cut and fill,				
	(vi) location of all drainage, erosion and sediment control measures including numbering for identification,				
	and				
	(vii) surface water monitoring locations;				
	(e) specific operating procedures such as dewatering and the treatment of water and sediment collected in				
	basins; and				
	(f) details on methods of temporary and permanent slope stabilisation to adjacent lands (including the				
B31	Erosion and Sediment Control Plans must be updated as construction progresses and site conditions change.	Construction	Not applicable. This OCMRP relates to operations only.	Not applicable. This OCMRP relates to operations only.	
501	Elosion and Countrie Control Financial Control Financial Control Contr	Construction	Thorapphoable: This Collina Totales to operations only.	Not applicable. This countri Telates to operations only.	
		0 ("	N. C. II. T. COMPR. I. C. C.	N. C. II. T. COMPR. L. C. C.	
B32	The CPESC must undertake monthly inspections during construction, report on implementation of the SWMP	Construction	Not applicable. This OCMRP relates to operations only.	Not applicable. This OCMRP relates to operations only.	
	and recommend any improvements to the SWMP and site control measures. The CPESC's report must be				
	provided to the Planning Secretary monthly for the duration of construction or another time period as agreed				
	by the Planning Secretary.				
B33	All temporary construction stage erosion and sediment control infrastructure that is intended to be converted	Construction	Not applicable. This OCMRP relates to operations only.	Not applicable. This OCMRP relates to operations only.	
	to permanent stormwater quality or on-site detention infrastructure must be constructed in accordance with				
	the revised stormwater design drawings approved by the Planning Secretary under Condition B4.				
B34	Conversion of construction stage erosion and sediment control infrastructure into permanent stormwater	Construction	Not applicable. This OCMRP relates to operations only.	Not applicable. This OCMRP relates to operations only.	
	quality or on-site detention infrastructure must only occur once the civil works (roads and drainage) have				
	been completed for the associated site sub catchment.				
	· ·				
B35	Where construction of sediment basins and stormwater outlet works (including clearing, scour protection/	Construction	Not applicable. This OCMRP relates to operations only.	Not applicable. This OCMRP relates to operations only.	
	erosion control) are to be undertaken outside the site on Crown land (being the banks and bed of the				
	Georges River), design those works must be prepared with the input of an aquatic ecologist, and evidence of				
	DPI (Crown Lands) approval is to be provided to the Planning Secretary prior to commencement of				
	construction. Details of finished works are to be submitted to DPI (Crown Lands) for information.				
	constitution of minority works are to be substituted to be information.				
	Stormwater Infrastructure Operation and Maintenance Plan				
B36	Prior to commencement of operation, the Applicant must prepare a Stormwater Infrastructure Operation and	Prior to operation	Confirm environmental management plan review process includes	Approved Stormwater Infrastructure Operation and Maintenance	
500	Maintenance Plan to manage the operation and maintenance of stormwater infrastructure on-site and off-site,	i noi to operation	a checklist against these requirements prior to submission to the	Plan	
	to the satisfaction of the Planning Secretary. The plan must form part of the OEMP required under Condition			i iaii.	
			Secretary for approval.		
I	C5 and must be implemented for the life of the assets and must include provision for:				
1	(a) the management and maintenance of the assets, including evidence that a maintenance contract is in	1	Confirm Secretary satisfied with Stormwater Infrastructure Operation		
1	place with a reputable and experienced maintenance contractor;	1	and Maintenance Plan.		
	(b) quarterly inspections, and inspections after major rainfall events including scour/ bank protection				I
1	structures;	1			
	(c) schedule for routine checking (at least quarterly), cleaning and servicing of all water quality devices/				
	systems in accordance with the manufacturer's and/ or designer's recommendations;	1			
	(d) maintenance of records of all maintenance activities undertaken;	1			
	(e) preparing quarterly maintenance reports, detailing the results of quarterly inspections, inspections after				
1	major rainfall events, and maintenance activities;				
	(f) recording results of water quality monitoring required under Condition B38;	1			
1	(g) investigation, management and mitigation of water quality target exceedances;				I
1	(h) requiring annual independent auditing; and	1			
	(1) procedures for submission of the quarterly maintenance reports and annual independent audit reports to				
	the Planning Secretary, including the results of inspections, management and maintenance actions and water				
1					I
	quality monitoring.			1	
	quality monitoring.			l I	
B37	In addition to the requirements for independent environmental audits under Conditions C16 to C18, the	Operation	Confirm engagement of independent auditor with experience in	Copy of annual stormwater quality system audit reports.	
B37		Operation	Confirm engagement of independent auditor with experience in WSUD.	Copy of annual stormwater quality system audit reports.	
B37	In addition to the requirements for independent environmental audits under Conditions C16 to C18, the	Operation		Copy of annual stormwater quality system audit reports.	
B37	In addition to the requirements for independent environmental audits under Conditions C16 to C18, the annual audit of the stormwater quality system must be undertaken by a suitably qualified professional with demonstrable experience in WSUD. The audit is to verify the condition of the treatment system(s), verify and	Operation	WSUD.	Copy of annual stormwater quality system audit reports.	
B37	In addition to the requirements for independent environmental audits under Conditions C16 to C18, the annual audit of the stormwater quality system must be undertaken by a suitably qualified professional with demonstrable experience in WSUD. The audit is to verify the condition of the treatment system(s), verify and document that the system(s) is working as intended, verify the system(s) has been cleaned adequately, verify	Operation	WSUD. Confirm annual independent audits are carried out in accordance	Copy of annual stormwater quality system audit reports.	
В37	In addition to the requirements for independent environmental audits under Conditions C16 to C18, the annual audit of the stormwater quality system must be undertaken by a suitably qualified professional with demonstrable experience in WSUD. The audit is to verify the condition of the treatment system(s), verify and document that the system(s) is working as intended, verify the system(s) has been cleaned adequately, verify there is no excessive build-up of material in the system(s) and identify any issues with the treatment system(s)	Operation	WSUD.	Copy of annual stormwater quality system audit reports.	
	In addition to the requirements for independent environmental audits under Conditions C16 to C18, the annual audit of the stormwater quality system must be undertaken by a suitably qualified professional with demonstrable experience in WSUD. The audit is to verify the condition of the treatment system(s), verify and document that the system(s) is working as intended, verify the system(s) has been cleaned adequately, verify there is no excessive build-up of material in the system(s) and identify any issues with the treatment system(s) which require rectification for the system(s) to adequately perform its intended function.	Operation	WSUD. Confirm annual independent audits are carried out in accordance	Copy of annual stormwater quality system audit reports.	
	In addition to the requirements for independent environmental audits under Conditions C16 to C18, the annual audit of the stormwater quality system must be undertaken by a suitably qualified professional with demonstrable experience in WSUD. The audit is to verify the condition of the treatment system(s), verify and document that the system(s) is working as intended, verify the system(s) has been cleaned adequately, verify there is no excessive build-up of material in the system(s) and identify any issues with the treatment system(s)	Operation	WSUD. Confirm annual independent audits are carried out in accordance	Copy of annual stormwater quality system audit reports.	

B38	Prior to commencement of operation, the Applicant must prepare a Stormwater Quality Monitoring Program in consultation with Council and the EPA. The program must form part of the OEMP required under Condition C5, be implemented for the life of the development and include the following: (a) base line water quality data; (b) monitoring parameters; (c) water quality assessment criteria; (d) receiving water quality monitoring sites in Anzac Creek and upstream and downstream of the site in the	Prior to operation	Confirm Stormwater Quality Monitoring Program review process includes a checklist against these requirements. Confirm Council and EPA consulted during development of Program.	Copy of an approved OEMP. Copy of SQMP. Record of consultation with Council and the EPA.
	Georges River; (e) monitoring of water quality at sediment basin/ on-site detention/ bioretention basin outlet channels and piped outlets discharging to the Georges River; (f) frequency of sampling, including wet weather sampling; (g) method of sampling and analysis; (h) assess water quality and quantity performance for construction discharges and ongoing stormwater			
	discharges from the development to ensure protection of the desired ecological values of Anzac Creek; and (I) include sampling locations and the frequency of sampling including wet weather sampling.			
	Acid Sulfate Soil Management			
B39	An Acid Sulfate Soils (ASS) Management Plan must be developed consistent with the Acid Sulfate Soils Manual and must: (a) deal with the unexpected discovery of actual or potential acid sulfate soils; and (b) include procedures for the investigation, handling, treatment and management of such soils and water seepage. The Plan is to form part of the CEMP required by Condition C2.	Prior to construction	Not applicable. This OCMRP relates to operations only.	Not applicable. This OCMRP relates to operations only.
	Land Disturbance, Earthworks and Importation Of Fill			
B40	The Applicant must: (a) keep accurate records of the source, volume and type of fill imported to, and material removed from, the site; and (b) make these records available to the Department or EPA upon request.	Construction	Not applicable. This OCMRP relates to operations only.	Not applicable. This OCMRP relates to operations only.
B41	Land disturbance and land filling activities must be undertaken: (a) in a phased manner, impacting a maximum contiguous area of 65 hectares at any one time; and (b) with no disturbance (including vegetation clearing) of another area (other than the construction of erosion and sediment control measures and associated drainage for the separation of clean and dirty water) until: (i) a C-factor of 0.05 has been achieved on the previous phase, and (iii) at least 75% of the permanent stabilisation works have been implemented for the previous phase, and (iii) at least 95% all of the permanent stabilisation works on any other previously disturbed area have been implemented. Note: for the purposes of this condition, permanent stabilisation works include established grass cover and for the southern fill area where future warehousing is proposed, must be in accordance with Condition B65.	Construction	Not applicable. This OCMRP relates to operations only.	Not applicable. This OCMRP relates to operations only.
B42	Stockpiling of imported fill is not permitted for longer than 6 months before placement.	At all times	Not applicable. This OCMRP relates to operations only.	Not applicable. This OCMRP relates to operations only.
B43	Stockpiles must: (a) not exceed 10 m in height; (b) be benched over 4 m in height; (c) have maximum of 1V:3H slopes or a steeper slope where certified by a suitably qualified geotechnical specialist; and (d) be stabilised if not worked on for more than 10 days.	At all times	Not applicable. This OCMRP relates to operations only.	Not applicable. This OCMRP relates to operations only.
B44	Placed fill must be stabilised if construction does not commence within 10 days.	At all times	Not applicable. This OCMRP relates to operations only.	Not applicable. This OCMRP relates to operations only.
B45	demonstrate that there are no impacts on adjacent lands, including biodiversity offset areas and the riparian corridor.	At all times	Not applicable. This OCMRP relates to operations only.	Not applicable. This OCMRP relates to operations only.
	Dust Minimisation			
B46	following criteria at private property not associated with the development: (a) 2 g/m2/month maximum increase in deposited dust level; and (b) 4 g/m2/month maximum deposited dust level.	At all times	Not applicable. This OCMRP relates to operations only.	Not applicable. This OCMRP relates to operations only.
	Prevention of Odours			

B47	The Applicant must ensure the development does not cause or permit the emission of any odour, which may be offensive odour (as defined in the POEO Act) outside of the premises (as defined in the POEO Act).	At all times	Confirm inclusion of odour management measures in OEMP.	An approved OEMP and POAQMP.	
			Review complaints register and incident register.	Incident reports and register.	
				Complaints register.	
	Operational Air Quality Management				
B47A	Prior to commencement of operation of the MPW development, the Applicant must prepare an Operational AQMP (AQMP) for the entire precinct (MPE + MPW) and submit for the approval of the Planning Secretary.	Prior to Operation - approval of AQMP	Confirm POAQMP prepared by suitable person.	An approved POAQMP.	
	The Applicant may submit a plan approved under an approval for the MPE site, provided it is amended to apply to and address air quality impacts of the MPW development. The AQMP must be prepared by a suitably qualified and experienced person/s and must form part of the CEMP required by condition C5. The AQMP must demonstrate how the development would comply with the conditions of this consent, and include: (a) identification of sources and quantify airborne pollutants; (b) best practice reactive and proactive control measures that will be implemented for each emission source; (c) provisions for the implementation of additional mitigation measures in response to issues identified during monitoring and reporting; (d) for all emission sources associated with site operations: (i) key performance indicator(s); (ii) monitoring method(s); (iii) location, frequency and duration of monitoring; (iv) record keeping;	opproved on venin	Confirm POAQMP includes CoC requirements.	Planning Secretary approval of POAQMP.	
	(v) complaints register; (vi) response procedures; and				
	(vii) compliance monitoring				
	(e) phased conversion to reach stackers of Tier 4 standard for particle emissions (or equivalent standard that is satisfactory to the Secretary) at the MPW site within ten years of first operation of the Site.				
B47B	The Applicant must:	Operation - upon	Visual inspections of dust and vehicle exhausts.	An approved POAQMP.	
	(a) not commence operation until the AQMP is approved by the Planning Secretary; and (b) operate the development in accordance with the AQMP by the Planning Secretary (and as revised and	approval of AQMP	Review of monitoring data and analysis of effectiveness of controls.	Air quality monitoring results.	
	approved by the Planning Secretary from time to time).		3		
				Independent Environmental Audits and compliance reporting.	
B48	Urban Heat Island Mitigation (UHIM) The Development must be designed and operated to meet Urban Heat Island Mitigation principles and to	Design and	Urban Design Development Report.	Urban Design Development Report.	
	achieve a 4°C degree decrease in temperature compared to neighbouring industrial developments by including measures such as:	Operation	Urban Heat Island Mitigation Report.	Urban Heat Island Mitigation Report.	
	(a) WSUD elements such as wetlands;		orban near stand witegation respons		
	(b) shade tree planting; (c) vegetation ground cover; (d) use of 'cool' building and pavement materials (i.e. those with high reflectivity in the infrared spectrum); and (e) green roofs.			Comparative assessment of ambient air temperatures on completion of operational built forms and estbalishment of mature vegetation.	
	Ecologically Sustainable Development				
B49	The Development must be designed and operated to meet ESD principles and include measures such as the following: (a) passive solar design; (b) use of energy efficient plant and equipment; (c) use of renewable energy sources; (d) cross-ventilation (e) selection of materials with lower energy manufacturing requirements; (f) use of locally sourced materials to reduce impacts associate with transport; (g) rainwater capture and reuse; (h) water efficient fixtures and fittings; and (l) waste minimisation and recycling.	Design and Operation	Urban Design Development Report.	Urban Design Development Report.	
B50	The Development must register for a 'design' and 'as built' rating under the Infrastructure Council of Australia (ISCA) rating tool for development infrastructure.	Design, Construction and Operation	Confirm registration of 'design' and 'as built' rating under the Infrastructure Council of Australia (ISCA) rating tool for development infrastructure.	Record of 'design' and 'as built' rating registration.	
B51	The Development must be designed and operated to meet minimum 4 star Green Star certification by the Green Building Council of Australia for warehouse design, construction and operation	Design and Operation	Confirm the requirements of 4 star Green Star certification by the Green Building Council of Australia for warehouse design, construction and operation.	Record of 4 star Green Star certification.	
1		1	Cross check design against the requirements.		
			cross check design against the requirements.		

B52	Prior to commencement of permanent built surface works and/ or landscaping, an Urban Design Development Report, Revised Landscape Design Drawings and Revised Architectural Drawings including plans, sections and details and supporting documentation must be submitted to the Planning Secretary for approval. Note: For the purposes of this condition, earthworks including placement of fill are not considered permanent built surface works.	Construction - Prior to commencement of permanent built surface works and/ or landscaping	Not applicable. This OCMRP relates to operations only.	Not applicable. This OCMRP relates to operations only.
B53	The Urban Design Development Report must be developed in consultation with the Government Architect NSW (GANSW) and provide detailed objectives for design and operation of the development and define place specific urban design principles incorporating those outlined in Conditions B48, B49 and B57. Details of the consultation are to be submitted as part of the Urban Design Development Report.	Construction	Not applicable. This OCMRP relates to operations only.	Not applicable. This OCMRP relates to operations only.
B54	The revised landscape and architectural drawings and design details must be at a suitable scale (minimum plan view scale of 1:1000 at A1 with sections and details at a minimum scale of 1:200 at A1) to demonstrate: (a) how the objectives and principles developed in the Urban Design Development Report required under Condition B53 have been incorporated into the design; (b) the revised warehouse layout in accordance with Condition B2; and (c) compliance with the criteria specified in Conditions B59 to B74.	Construction	Not applicable. This OCMRP relates to operations only.	Not applicable. This OCMRP relates to operations only.
B55	Urban Design and Landscape Independent Peer Review An independent peer review report must be submitted with the Urban Design Development Report and Revised Landscape Design Drawings and Revised Architectural Drawings and supporting documentation.	Construction	Not applicable. This OCMRP relates to operations only.	Not applicable. This OCMRP relates to operations only.
B56	The review must: (a) be undertaken by an expert(s) in urban design and landscaping (for example, a member of the State Design Review Panel); (b) include an assessment of the Revised Landscape Design Drawings, Revised Architectural Drawings and supporting documentation against the objectives and urban design principles established in the Urban Design Development Report and all relevant conditions, stating whether the drawings demonstrate achievement of the objectives and urban design principles and that all relevant conditions of this consent have been satisfied; and (c) include comments justifying conclusions reached in the assessment. Note: The revised landscape drawings, architectural drawings and supporting documentation will not be accepted until they meet the objectives and design principles and all relevant conditions to the satisfaction of, with justification provided by, the peer reviewer.	Construction	Not applicable. This OCMRP relates to operations only.	Not applicable. This OCMRP relates to operations only.
	Landscape Design			
B57	The Revised Landscape Design Drawings must demonstrate a design that generally incorporates the principles outlined in Better Placed, Greener Places and the Green Grid documents by the NSW Government Architect and the Western Sydney District Plan (March 2018) by the Greater Sydney Commission, and: (a) provide for visitor and worker amenity; (b) incorporate 'safer by design' principles; (c) use locally indigenous species; (d) be integrated with the stormwater system design set out in the Revised Stormwater Design Drawings required under Condition B4; and (e) mitigate the visual impacts of buildings and infrastructure particularly when viewed from Casula.	Construction	Not applicable. This OCMRP relates to operations only.	Not applicable. This OCMRP relates to operations only.
	Design Criteria			
B58	The Revised Landscape Design Drawings and Revised Architectural Drawings and associated elements must demonstrate a design that meets the design criteria and other requirements listed in Conditions B59 to B74.	Design	Not applicable. This OCMRP relates to operations only.	Not applicable. This OCMRP relates to operations only.
B59	Staff and Visitor Facilities Pedestrian and cycle paths must:	Construction	Not applicable. This OCMRP relates to operations only.	Not applicable. This OCMRP relates to operations only.
	(a) be provided through the site to provide connections to Moorebank Avenue, the rail terminal office and between warehouses and the freight village; and (b) integrate with existing and planned footpaths or cycleways in the locality.			
B60	Paths must be integrated with landscaping and include meanders to allow for canopy tree clusters and a more varied walking/ riding experience.	Construction	Not applicable. This OCMRP relates to operations only.	Not applicable. This OCMRP relates to operations only.

B61	The rail terminal office, freight village and each warehouse must include an outdoor meal break area with shade, seating, lighting and landscaping including shrubs and groundcover and canopy trees where reasonable. In addition, the freight village outdoor area(s) must include a water fountain(s) or other fresh drinking water provision.	Construction	Not applicable. This OCMRP relates to operations only.	Not applicable. This OCMRP relates to operations only.
B62	Secure bicycle parking and end-of-trip facilities must provide: (a) a minimum 1 staff bicycle parking per 10 staff (or 1 per 10 car spaces if staff numbers are undetermined); (b) compliance with the minimum requirements of AS 2890.3:2015 Parking facilities - Bicycle parking for the layout, design and security of bicycle facilities, and be located in easy to access, well-lit areas that incorporate passive surveillance; and (c) under cover bike storage, showers and change facilities at each warehouse sufficient to accommodate the needs of the forecast number of employees.	Construction	Not applicable. This OCMRP relates to operations only.	Not applicable. This OCMRP relates to operations only.
	Landscaping			
B63	The following minimum setbacks apply: (a) 18 m from Moorebank Avenue with minimum soft landscaped width of 10 m, subject to any variation agreed to by the Planning Secretary at the site entrance for the purpose of facilitating the primary access driveway into the site; and (b) 5 m setback from the western internal road to warehouse carparks. Note: See also Condition B2.	Construction	Not applicable. This OCMRP relates to operations only.	Not applicable. This OCMRP relates to operations only.
B64	Canopy tree planting must be provided around the perimeter of the site, including the southern fill area where future warehousing is proposed.	Construction	Not applicable. This OCMRP relates to operations only.	Not applicable. This OCMRP relates to operations only.
B65	The southern fill area where future warehousing is proposed must be topsoiled and hydroseeded with native grasses.	Construction	Not applicable. This OCMRP relates to operations only.	Not applicable. This OCMRP relates to operations only.
B66	Perimeter fill batters must be stabilised with vegetation.	Construction	Not applicable. This OCMRP relates to operations only.	Not applicable. This OCMRP relates to operations only.
B67	Landscaping within the warehouse area must include dense canopy tree planting, shrubs, sedges, herbs, ground covers and tufted native grasses primarily derived from OEH lists of Cumberland Plain Woodland. The canopy tree mix must include some or all of the following species: Eucalyptus crebra, Eucalyptus moluccana Eucalyptus amplifolia, Eucalyptus bosistoana, Eucalyptus eugenioides, Eucalyptus tereticornis, Eucalyptus punctate, Eucalyptus baueriana, Corymbia maculata, Angophora floribunda and Angophora bakeri.	Construction	Not applicable. This OCMRP relates to operations only.	Not applicable. This OCMRP relates to operations only.
B68	The following minimum landscaping requirements apply: (a) 15% of the warehouse area landscaped at ground level, 10% of which must be soft landscaping, excluding the OSD basins unless they are accepted as contributing to soft landscaping in the peer review report required under Condition B55; (b) 1 canopy tree per 30 m2 of landscaped area; and (c) a 2.5 m wide landscaped bay every 6-8 car spaces to provide shade within carpark areas or alternative carpark landscaping (such as linear planting of vegetation of a minimum width of 2m between rows of carparking) accepted as providing adequate shade in the peer review report required under Condition B55. Note: For the purposes of this condition, canopy trees are not required to be planted on or immediately adjacent to vehicle paths between the intermodal terminal and the eastern elevation of each warehouse.	Construction	Not applicable. This OCMRP relates to operations only.	Not applicable. This OCMRP relates to operations only.
	Noise Walls, Retaining Walls and Fencing			
B69	Perimeter and on-site detention and biofiltration/ bioretention basin fences higher than 1.2m must be transparent and dark in colour but not constructed of chain wire, to provide visual amenity	Construction	Not applicable. This OCMRP relates to operations only.	Not applicable. This OCMRP relates to operations only.
B70	Boundary fencing design must allow for fauna movement where required under Condition B152(b).	Construction	Not applicable. This OCMRP relates to operations only.	Not applicable. This OCMRP relates to operations only.

B71	Screen fencing and planting must be provided around waste bins or other outside storage areas.	Construction	Not applicable. This OCMRP relates to operations only.	Not applicable. This OCMRP relates to operations only.
B72	Screen planting must be provided on both sides of noise walls.	Construction	Not applicable. This OCMRP relates to operations only.	Not applicable. This OCMRP relates to operations only.
B73	Retaining wall materials and colours must be of a natural appearance and incorporate landscaping.	Construction	Not applicable. This OCMRP relates to operations only.	Not applicable. This OCMRP relates to operations only.
B74	Noise barriers must minimise visual and amenity impacts and be designed in accordance with the Noise wall design guideline – Design guideline to improve the appearance of noise walls in NSW (RMS, March 2016). Urban Design and Landscaping Supporting Information	Construction	Not applicable. This OCMRP relates to operations only.	Not applicable. This OCMRP relates to operations only.
B75	The following must be included on, or provided with the Revised Landscape Design Drawings required under Condition B52: (a) irrigation systems; (b) planting schedule including tree and shrub species, expected mature height, planting densities and pot sizzes; (c) soil specification and depth for landscaped areas in relation to pot sizes and species to ensure the viability of shrubs and trees; (d) landscaping around the southern and northern boundaries of the site; and (e) noise wall, retaining wall and fencing graphics and material details.	Construction	Not applicable. This OCMRP relates to operations only.	Not applicable. This OCMRP relates to operations only.
	Lighting			
B76	Operational lighting must: (a) comply with the latest version of AS 4282-1997 - Control of the obtrusive effects of outdoor lighting (Standards Australia, 1997); and (b) be designed to reduce light spill and be mounted, screened and directed in such a manner that it does not create a nuisance and minimises visual impacts to surrounding properties, the public road network, the Georges River riparian corridor and the Boot Land.	Operation	Confirm UDDR details these requirements.	Approved UDDR. Independent Audits and Compliance reporting.
	Signage			
B77	The following signage is not permitted: (a) general advertising or moving or flashing signs; (b) west facing illuminated building signage visible from residences; and (c) internally illuminated signs that are visible from residences;	At all times	Confirm UDDR details these requirements. Confirm OEMP identifies signage restrictions. Visual inspections and compliance reporting.	Approved UDDR. Approved OEMP. Compliance reporting.
B78	Signage must not occupy more than 10% of any façade or wall of a building.	At all times	Confirm UDDR details these requirements. Confirm OEMP identifies signage restrictions.	Approved UDDR. Approved OEMP.
	Duilding Clear Loyale		Visual inspections and compliance reporting.	Compliance reporting.
B79	Building Floor Levels Building floor levels must be a minimum of 150 mm above the maximum design stormwater overland flow path levels. Building floor levels and associated maximum design stormwater overland flow path levels to AHD must be indicated on the architectural cross-section drawings.	Design, Prior to Construction	Visual inspections and compliance reporting. Not applicable. This OCMRP relates to operations only.	Compliance reporting. Not applicable. This OCMRP relates to operations only.
B79	Building floor levels must be a minimum of 150 mm above the maximum design stormwater overland flow path levels. Building floor levels and associated maximum design stormwater overland flow path levels to			

B81	Rainwater must be used for irrigation, all internal non-potable uses, the container washdown facility and be	Construction and	Confirm UDDR details these requirements.	Approved UDDR.
	considered for cooling towers; heating, ventilation, and air conditioning; and ground source heat exchange.	Operation		
1			Inspections and compliance reporting.	Inspection records and compliance reports.
	Landscape Maintenance			
D00		District constitution	IVAAD to be seen at the selection of the	0
B82	Prior to commencement of operation, the Applicant must prepare a Landscape Vegetation Management Plan	Prior to operation	LVMP to be prepared by suitably qualified and experienced person.	Copy of approved LVMP.
	(LVMP) and submit it to the Planning Secretary for approval. The LVMP must be prepared by a suitably			
	qualified and experienced person(s) and form part of the OEMP required under Condition C5. The LVMP		Confirm LVMP contains CoC requirements.	Secretary approval of LVMP.
	must include:			
	(a) an inspection and maintenance schedule and require replacement plantings for shrubs and trees which		Submission of LVMP for approval.	
	fail at an equivalent pot size or larger; and			
	(b) graffiti management.			
	Pest and Weed Control			
B83	The Applicant must:	At all times	Confirm OFFMP includes pest and weed management measures.	Copy of approved OFFMP.
233	(a) implement measures to manage pests, vermin and declared noxious weeds on the site; and	, wall unics	Committee of the includes pest and weed management measures.	copy or approved or rivil .
1	(b) inspect the site on a regular basis to ensure that these measures are working effectively, and that pests,		Vigual inspections and compliance reporting	Records of inspections and compliance reporting.
1			Visual inspections and compliance reporting.	necords of inspections and compliance reporting.
1	vermin or noxious weeds are not present on site in sufficient numbers to pose an environmental hazard, or			
	cause the loss of amenity in the surrounding area.			
1	Note: For the purposes of this condition, noxious weeds are those species subject to an order declared under			
1	the Biosecurity Act 2015.			
1				
	Traffic and Access			
B84		Drior to issue of	For reference.	For reference
D04	The Applicant is to undertake the following road infrastructure upgrades, in accordance with the specified	Prior to issue of	roi reletence.	For reference.
	timing requirements as set out in Table 1.	Occupation		
		Certificate for		
		Warehousing in		
		excess of 100,00		
		sqm GFA		
B85	The swept path of the longest vehicle entering and exiting the subject site, as well as maneuverability through	At all times	Confirm OTAMP includes consideration of Austroads Requirements	Copy of approved OTAMP.
1	the site, must be in accordance with Austroads requirements. Prior to commencement of construction of		· ·	
	permanent built surface works, a plan must be submitted to the Planning Secretary and RMS for approval,			Secretary approval of OTAMP.
1	which shows that the proposed development complies with this requirement.			
	The state of the s			
B86	The layout of the proposed car parking areas associated with the subject development (including driveways,	Construction	Not applicable. This OCMRP relates to operations only.	Not applicable. This OCMRP relates to operations only.
D00	The layout of the proposed car parking areas associated with the subject development (including driveways,	TOURSHUGHON		INOLADORGADIE. THIS OCIVIED TELAIES TO ODERATIONS OFFICE.
				,
	grades, turn paths, sight distance requirements in relation to landscaping and/ or fencing, aisle widths, aisle		,	
	grades, turn paths, sight distance requirements in relation to landscaping and/ or fencing, aisle widths, aisle lengths, and parking bay dimensions) must be in accordance with AS2890.1-2004 Parking facilities Off-street			,
	grades, turn paths, sight distance requirements in relation to landscaping and/ or fencing, aisle widths, aisle lengths, and parking bay dimensions) must be in accordance with AS2890.1-2004 Parking facilities Off-street car parking, AS2890.6-2009 Parking facilities Off-street parking for people with disabilities and AS2890.2-			
	grades, turn paths, sight distance requirements in relation to landscaping and/ or fencing, aisle widths, aisle lengths, and parking bay dimensions) must be in accordance with AS2890.1-2004 Parking facilities Off-street			
	grades, turn paths, sight distance requirements in relation to landscaping and/ or fencing, aisle widths, aisle lengths, and parking bay dimensions) must be in accordance with AS2890.1-2004 Parking facilities Off-street car parking, AS2890.6-2009 Parking facilities Off-street parking for people with disabilities and AS2890.2-			
	grades, turn paths, sight distance requirements in relation to landscaping and/ or fencing, aisle widths, aisle lengths, and parking bay dimensions) must be in accordance with AS2890.1-2004 Parking facilities Off-street car parking, AS2890.6-2009 Parking facilities Off-street parking for people with disabilities and AS2890.2-2002 Parking facilities Off-street commercial vehicle facilities for heavy vehicle usage.			
B87	grades, turn paths, sight distance requirements in relation to landscaping and/or fencing, aisle widths, aisle lengths, and parking bay dimensions) must be in accordance with AS2890.1-2004 Parking facilities Off-street car parking, AS2890.6-2009 Parking facilities Off-street parking for people with disabilities and AS2890.2-2002 Parking facilities Off-street commercial vehicle facilities for heavy vehicle usage. The Applicant is to locate any drainage infrastructure to support the Stage 2 development entirely within the	Construction	Not applicable. This OCMRP relates to operations only.	Not applicable. This OCMRP relates to operations only.
B87	grades, turn paths, sight distance requirements in relation to landscaping and/ or fencing, aisle widths, aisle lengths, and parking bay dimensions) must be in accordance with AS2890.1-2004 Parking facilities Off-street car parking, AS2890.6-2009 Parking facilities Off-street parking for people with disabilities and AS2890.2-2002 Parking facilities Off-street commercial vehicle facilities for heavy vehicle usage.			
B87	grades, turn paths, sight distance requirements in relation to landscaping and/ or fencing, aisle widths, aisle lengths, and parking bay dimensions) must be in accordance with AS2890.1-2004 Parking facilities Off-street parking for people with disabilities and AS2890.2-2002 Parking facilities Off-street parking for people with disabilities and AS2890.2-2002 Parking facilities Off-street commercial vehicle facilities for heavy vehicle usage. The Applicant is to locate any drainage infrastructure to support the Stage 2 development entirely within the development site and not within the roadway, unless agreed by TINSW and / or Liverpool City Council.			
B87	grades, turn paths, sight distance requirements in relation to landscaping and/or fencing, aisle widths, aisle lengths, and parking bay dimensions) must be in accordance with AS2890.1-2004 Parking facilities Off-street car parking, AS2890.6-2009 Parking facilities Off-street parking for people with disabilities and AS2890.2-2002 Parking facilities Off-street commercial vehicle facilities for heavy vehicle usage. The Applicant is to locate any drainage infrastructure to support the Stage 2 development entirely within the			
B87	grades, turn paths, sight distance requirements in relation to landscaping and/ or fencing, aisle widths, aisle lengths, and parking bay dimensions) must be in accordance with AS2890.1-2004 Parking facilities Off-street car parking, AS2890.6-2009 Parking facilities Off-street parking for people with disabilities and AS2890.2-2002 Parking facilities Off-street commercial vehicle facilities for heavy vehicle usage. The Applicant is to locate any drainage infrastructure to support the Stage 2 development entirely within the development site and not within the roadway, unless agreed by TiNSW and / or Liverpool City Council. The location of other existing and future utility and service infrastructure must be located outside the roadway.			
B87	grades, turn paths, sight distance requirements in relation to landscaping and/ or fencing, aisle widths, aisle lengths, and parking bay dimensions) must be in accordance with AS2890.1-2004 Parking facilities Off-street car parking, AS2890.6-2009 Parking facilities Off-street parking for people with disabilities and AS2890.2-2002 Parking facilities Off-street commercial vehicle facilities for heavy vehicle usage. The Applicant is to locate any drainage infrastructure to support the Stage 2 development entirely within the development site and not within the roadway, unless agreed by TINSW and / or Liverpool City Council. The location of other existing and future utility and service infrastructure must be located outside the roadway being upgraded unless provision within the roadway is agreed by TINSW and / or Liverpool City Council with			
B87	grades, turn paths, sight distance requirements in relation to landscaping and/ or fencing, aisle widths, aisle lengths, and parking bay dimensions) must be in accordance with AS2890.1-2004 Parking facilities Off-street car parking, AS2890.6-2009 Parking facilities Off-street parking for people with disabilities and AS2890.2-2002 Parking facilities Off-street commercial vehicle facilities for heavy vehicle usage. The Applicant is to locate any drainage infrastructure to support the Stage 2 development entirely within the development site and not within the roadway, unless agreed by TiNSW and / or Liverpool City Council. The location of other existing and future utility and service infrastructure must be located outside the roadway.			
	grades, turn paths, sight distance requirements in relation to landscaping and/ or fencing, aisle widths, aisle lengths, and parking bay dimensions) must be in accordance with AS2890.1-2004 Parking facilities Off-street car parking, AS2890.6-2009 Parking facilities Off-street parking for people with disabilities and AS2890.2-2002 Parking facilities Off-street parking for people with disabilities and AS2890.2-2002 Parking facilities Off-street commercial vehicle facilities for heavy vehicle usage. The Applicant is to locate any drainage infrastructure to support the Stage 2 development entirely within the development site and not within the roadway, unless agreed by TINSW and / or Liverpool City Council. The location of other existing and future utility and service infrastructure must be located outside the roadway being upgraded unless provision within the roadway is agreed by TINSW and / or Liverpool City Council with relevant Roads Act 1993 approval.	Construction	Not applicable. This OCMRP relates to operations only.	Not applicable. This OCMRP relates to operations only.
B87	grades, turn paths, sight distance requirements in relation to landscaping and/ or fencing, aisle widths, aisle lengths, and parking bay dimensions) must be in accordance with AS2890.1-2004 Parking facilities Off-street car parking, AS2890.6-2009 Parking facilities Off-street parking for people with disabilities and AS2890.2-2002 Parking facilities Off-street commercial vehicle facilities for heavy vehicle usage. The Applicant is to locate any drainage infrastructure to support the Stage 2 development entirely within the development site and not within the roadway, unless agreed by TINSW and / or Liverpool City Council. The location of other existing and future utility and service infrastructure must be located outside the roadway being upgraded unless provision within the roadway is agreed by TINSW and / or Liverpool City Council with relevant Roads Act 1993 approval. Road design must incorporate any structures for fauna movement between the Georges River riparian			
	grades, turn paths, sight distance requirements in relation to landscaping and/ or fencing, aisle widths, aisle lengths, and parking bay dimensions) must be in accordance with AS2890.1-2004 Parking facilities Off-street car parking, AS2890.6-2009 Parking facilities Off-street parking for people with disabilities and AS2890.2-2002 Parking facilities Off-street commercial vehicle facilities for heavy vehicle usage. The Applicant is to locate any drainage infrastructure to support the Stage 2 development entirely within the development site and not within the roadway, unless agreed by TfNSW and / or Liverpool City Council. The location of other existing and future utility and service infrastructure must be located outside the roadway being upgraded unless provision within the roadway is agreed by TfNSW and / or Liverpool City Council with relevant Roads Act 1993 approval. Road design must incorporate any structures for fauna movement between the Georges River riparian corridor and the Boot Land, either under or below the road, that have been identified by the Management	Construction	Not applicable. This OCMRP relates to operations only.	Not applicable. This OCMRP relates to operations only.
	grades, turn paths, sight distance requirements in relation to landscaping and/ or fencing, aisle widths, aisle lengths, and parking bay dimensions) must be in accordance with AS2890.1-2004 Parking facilities Off-street car parking, AS2890.6-2009 Parking facilities Off-street parking for people with disabilities and AS2890.2-2002 Parking facilities Off-street commercial vehicle facilities for heavy vehicle usage. The Applicant is to locate any drainage infrastructure to support the Stage 2 development entirely within the development site and not within the roadway, unless agreed by TNSW and / or Liverpool City Council. The location of other existing and future utility and service infrastructure must be located outside the roadway being upgraded unless provision within the roadway is agreed by TNSW and / or Liverpool City Council with relevant Roads Act 1993 approval. Road design must incorporate any structures for fauna movement between the Georges River riparian corridor and the Boot Land, either under or below the road, that have been identified by the Management Plan as required under Condition B152.	Construction	Not applicable. This OCMRP relates to operations only.	Not applicable. This OCMRP relates to operations only.
	grades, turn paths, sight distance requirements in relation to landscaping and/ or fencing, aisle widths, aisle lengths, and parking bay dimensions) must be in accordance with AS2890.1-2004 Parking facilities Off-street car parking, AS2890.6-2009 Parking facilities Off-street parking for people with disabilities and AS2890.2-2002 Parking facilities Off-street commercial vehicle facilities for heavy vehicle usage. The Applicant is to locate any drainage infrastructure to support the Stage 2 development entirely within the development site and not within the roadway, unless agreed by TfNSW and / or Liverpool City Council. The location of other existing and future utility and service infrastructure must be located outside the roadway being upgraded unless provision within the roadway is agreed by TfNSW and / or Liverpool City Council with relevant Roads Act 1993 approval. Road design must incorporate any structures for fauna movement between the Georges River riparian corridor and the Boot Land, either under or below the road, that have been identified by the Management	Construction	Not applicable. This OCMRP relates to operations only.	Not applicable. This OCMRP relates to operations only.
B88	grades, turn paths, sight distance requirements in relation to landscaping and/ or fencing, aisle widths, aisle lengths, and parking bay dimensions) must be in accordance with AS2890.1-2004 Parking facilities Off-street car parking, AS2890.6-2009 Parking facilities Off-street parking for people with disabilities and AS2890.2-2002 Parking facilities Off-street commercial vehicle facilities for heavy vehicle usage. The Applicant is to locate any drainage infrastructure to support the Stage 2 development entirely within the development site and not within the roadway, unless agreed by TTNSW and / or Liverpool City Council. The location of other existing and future utility and service infrastructure must be located outside the roadway being upgraded unless provision within the roadway is agreed by TTNSW and / or Liverpool City Council with relevant Roads Act 1993 approval. Road design must incorporate any structures for fauna movement between the Georges River riparian corridor and the Boot Land, either under or below the road, that have been identified by the Management Plan as required under Condition B152. Note: See also Condition B2(I) and B152(d)	Construction	Not applicable. This OCMRP relates to operations only. Not applicable. This OCMRP relates to operations only.	Not applicable. This OCMRP relates to operations only. Not applicable. This OCMRP relates to operations only.
	grades, turn paths, sight distance requirements in relation to landscaping and/ or fencing, aisle widths, aisle lengths, and parking bay dimensions) must be in accordance with AS2890.1-2004 Parking facilities Off-street car parking, AS2890.6-2009 Parking facilities Off-street parking for people with disabilities and AS2890.2-2002 Parking facilities Off-street commercial vehicle facilities for heavy vehicle usage. The Applicant is to locate any drainage infrastructure to support the Stage 2 development entirely within the development site and not within the roadway, unless agreed by TINSW and / or Liverpool City Council. The location of other existing and future utility and service infrastructure must be located outside the roadway being upgraded unless provision within the roadway is agreed by TINSW and / or Liverpool City Council with relevant Roads Act 1993 approval. Road design must incorporate any structures for fauna movement between the Georges River riparian corridor and the Boot Land, either under or below the road, that have been identified by the Management Plan as required under Condition B152. Note: See also Condition B2(I) and B152(d) Heavy vehicles used for haulage of imported fill or freight must not use Cambridge Avenue during	Construction Design Construction and	Not applicable. This OCMRP relates to operations only.	Not applicable. This OCMRP relates to operations only.
B88	grades, turn paths, sight distance requirements in relation to landscaping and/ or fencing, aisle widths, aisle lengths, and parking bay dimensions) must be in accordance with AS2890.1-2004 Parking facilities Off-street car parking, AS2890.6-2009 Parking facilities Off-street parking for people with disabilities and AS2890.2-2002 Parking facilities Off-street commercial vehicle facilities for heavy vehicle usage. The Applicant is to locate any drainage infrastructure to support the Stage 2 development entirely within the development site and not within the roadway, unless agreed by TTNSW and / or Liverpool City Council. The location of other existing and future utility and service infrastructure must be located outside the roadway being upgraded unless provision within the roadway is agreed by TTNSW and / or Liverpool City Council with relevant Roads Act 1993 approval. Road design must incorporate any structures for fauna movement between the Georges River riparian corridor and the Boot Land, either under or below the road, that have been identified by the Management Plan as required under Condition B152. Note: See also Condition B2(I) and B152(d)	Construction	Not applicable. This OCMRP relates to operations only. Not applicable. This OCMRP relates to operations only. Confirm OTAMP details requirement.	Not applicable. This OCMRP relates to operations only. Not applicable. This OCMRP relates to operations only. Copy of approved OTAMP.
B88	grades, turn paths, sight distance requirements in relation to landscaping and/ or fencing, aisle widths, aisle lengths, and parking bay dimensions) must be in accordance with AS2890.1-2004 Parking facilities Off-street car parking, AS2890.6-2009 Parking facilities Off-street parking for people with disabilities and AS2890.2-2002 Parking facilities Off-street commercial vehicle facilities for heavy vehicle usage. The Applicant is to locate any drainage infrastructure to support the Stage 2 development entirely within the development site and not within the roadway, unless agreed by TINSW and / or Liverpool City Council. The location of other existing and future utility and service infrastructure must be located outside the roadway being upgraded unless provision within the roadway is agreed by TINSW and / or Liverpool City Council with relevant Roads Act 1993 approval. Road design must incorporate any structures for fauna movement between the Georges River riparian corridor and the Boot Land, either under or below the road, that have been identified by the Management Plan as required under Condition B152. Note: See also Condition B2(I) and B152(d) Heavy vehicles used for haulage of imported fill or freight must not use Cambridge Avenue during	Construction Design Construction and	Not applicable. This OCMRP relates to operations only. Not applicable. This OCMRP relates to operations only.	Not applicable. This OCMRP relates to operations only. Not applicable. This OCMRP relates to operations only.
B88	grades, turn paths, sight distance requirements in relation to landscaping and/ or fencing, aisle widths, aisle lengths, and parking bay dimensions) must be in accordance with AS2890.1-2004 Parking facilities Off-street car parking, AS2890.6-2009 Parking facilities Off-street parking for people with disabilities and AS2890.2-2002 Parking facilities Off-street commercial vehicle facilities for heavy vehicle usage. The Applicant is to locate any drainage infrastructure to support the Stage 2 development entirely within the development site and not within the roadway, unless agreed by TINSW and / or Liverpool City Council. The location of other existing and future utility and service infrastructure must be located outside the roadway being upgraded unless provision within the roadway is agreed by TINSW and / or Liverpool City Council with relevant Roads Act 1993 approval. Road design must incorporate any structures for fauna movement between the Georges River riparian corridor and the Boot Land, either under or below the road, that have been identified by the Management Plan as required under Condition B152. Note: See also Condition B2(I) and B152(d) Heavy vehicles used for haulage of imported fill or freight must not use Cambridge Avenue during	Construction Design Construction and	Not applicable. This OCMRP relates to operations only. Not applicable. This OCMRP relates to operations only. Confirm OTAMP details requirement.	Not applicable. This OCMRP relates to operations only. Not applicable. This OCMRP relates to operations only. Copy of approved OTAMP. Secretary approval of OTAMP.
B88	grades, turn paths, sight distance requirements in relation to landscaping and/ or fencing, aisle widths, aisle lengths, and parking bay dimensions) must be in accordance with AS2890.1-2004 Parking facilities Off-street car parking, AS2890.6-2009 Parking facilities Off-street parking for people with disabilities and AS2890.2-2002 Parking facilities Off-street commercial vehicle facilities for heavy vehicle usage. The Applicant is to locate any drainage infrastructure to support the Stage 2 development entirely within the development site and not within the roadway, unless agreed by TINSW and / or Liverpool City Council. The location of other existing and future utility and service infrastructure must be located outside the roadway being upgraded unless provision within the roadway is agreed by TINSW and / or Liverpool City Council with relevant Roads Act 1993 approval. Road design must incorporate any structures for fauna movement between the Georges River riparian corridor and the Boot Land, either under or below the road, that have been identified by the Management Plan as required under Condition B152. Note: See also Condition B2(I) and B152(d) Heavy vehicles used for haulage of imported fill or freight must not use Cambridge Avenue during	Construction Design Construction and	Not applicable. This OCMRP relates to operations only. Not applicable. This OCMRP relates to operations only. Confirm OTAMP details requirement.	Not applicable. This OCMRP relates to operations only. Not applicable. This OCMRP relates to operations only. Copy of approved OTAMP.
B88	grades, turn paths, sight distance requirements in relation to landscaping and/ or fencing, aisle widths, aisle lengths, and parking bay dimensions) must be in accordance with AS2890.1-2004 Parking facilities Off-street car parking, AS2890.6-2009 Parking facilities Off-street parking for people with disabilities and AS2890.2-2002 Parking facilities Off-street commercial vehicle facilities for heavy vehicle usage. The Applicant is to locate any drainage infrastructure to support the Stage 2 development entirely within the development site and not within the roadway, unless agreed by TINSW and / or Liverpool City Council. The location of other existing and future utility and service infrastructure must be located outside the roadway being upgraded unless provision within the roadway is agreed by TINSW and / or Liverpool City Council with relevant Roads Act 1993 approval. Road design must incorporate any structures for fauna movement between the Georges River riparian corridor and the Boot Land, either under or below the road, that have been identified by the Management Plan as required under Condition B152. Note: See also Condition B2(I) and B152(d) Heavy vehicles used for haulage of imported fill or freight must not use Cambridge Avenue during	Construction Design Construction and	Not applicable. This OCMRP relates to operations only. Not applicable. This OCMRP relates to operations only. Confirm OTAMP details requirement.	Not applicable. This OCMRP relates to operations only. Not applicable. This OCMRP relates to operations only. Copy of approved OTAMP. Secretary approval of OTAMP. Copy of Drivers Code of Conduct.
B88	grades, turn paths, sight distance requirements in relation to landscaping and/ or fencing, aisle widths, aisle lengths, and parking bay dimensions) must be in accordance with AS2890.1-2004 Parking facilities Off-street car parking, AS2890.6-2009 Parking facilities Off-street parking for people with disabilities and AS2890.2-2002 Parking facilities Off-street commercial vehicle facilities for heavy vehicle usage. The Applicant is to locate any drainage infrastructure to support the Stage 2 development entirely within the development site and not within the roadway, unless agreed by TINSW and / or Liverpool City Council. The location of other existing and future utility and service infrastructure must be located outside the roadway being upgraded unless provision within the roadway is agreed by TINSW and / or Liverpool City Council with relevant Roads Act 1993 approval. Road design must incorporate any structures for fauna movement between the Georges River riparian corridor and the Boot Land, either under or below the road, that have been identified by the Management Plan as required under Condition B152. Note: See also Condition B2(I) and B152(d) Heavy vehicles used for haulage of imported fill or freight must not use Cambridge Avenue during	Construction Design Construction and	Not applicable. This OCMRP relates to operations only. Not applicable. This OCMRP relates to operations only. Confirm OTAMP details requirement.	Not applicable. This OCMRP relates to operations only. Not applicable. This OCMRP relates to operations only. Copy of approved OTAMP. Secretary approval of OTAMP.
B88	grades, turn paths, sight distance requirements in relation to landscaping and/ or fencing, aisle widths, aisle lengths, and parking bay dimensions) must be in accordance with AS2890.1-2004 Parking facilities Off-street car parking, AS2890.6-2009 Parking facilities Off-street parking for people with disabilities and AS2890.2-2002 Parking facilities Off-street commercial vehicle facilities for heavy vehicle usage. The Applicant is to locate any drainage infrastructure to support the Stage 2 development entirely within the development site and not within the roadway, unless agreed by TINSW and / or Liverpool City Council. The location of other existing and future utility and service infrastructure must be located outside the roadway being upgraded unless provision within the roadway is agreed by TINSW and / or Liverpool City Council with relevant Roads Act 1993 approval. Road design must incorporate any structures for fauna movement between the Georges River riparian corridor and the Boot Land, either under or below the road, that have been identified by the Management Plan as required under Condition B152. Note: See also Condition B2(I) and B152(d) Heavy vehicles used for haulage of imported fill or freight must not use Cambridge Avenue during	Construction Design Construction and	Not applicable. This OCMRP relates to operations only. Not applicable. This OCMRP relates to operations only. Confirm OTAMP details requirement.	Not applicable. This OCMRP relates to operations only. Not applicable. This OCMRP relates to operations only. Copy of approved OTAMP. Secretary approval of OTAMP. Copy of Drivers Code of Conduct.
B88	grades, turn paths, sight distance requirements in relation to landscaping and/ or fencing, aisle widths, aisle lengths, and parking bay dimensions) must be in accordance with AS2890.1-2004 Parking failities Off-street car parking, AS2890.6-2009 Parking facilities Off-street parking for people with disabilities and AS2890.2-2002 Parking facilities Off-street commercial vehicle facilities for heavy vehicle usage. The Applicant is to locate any drainage infrastructure to support the Stage 2 development entirely within the development site and not within the roadway, unless agreed by TiNSW and / or Liverpool City Council. The location of other existing and future utility and service infrastructure must be located outside the roadway being upgraded unless provision within the roadway is agreed by TiNSW and / or Liverpool City Council with relevant Roads Act 1993 approval. Road design must incorporate any structures for fauna movement between the Georges River riparian corridor and the Boot Land, either under or below the road, that have been identified by the Management Plan as required under Condition B152. Note: See also Condition B2(I) and B152(d) Heavy vehicles used for haulage of imported fill or freight must not use Cambridge Avenue during construction and operation of the development.	Construction Design Construction and operation	Not applicable. This OCMRP relates to operations only. Not applicable. This OCMRP relates to operations only. Confirm OTAMP details requirement. Inclusion of requirement in Drivers Code of Conduct.	Not applicable. This OCMRP relates to operations only. Not applicable. This OCMRP relates to operations only. Copy of approved OTAMP. Secretary approval of OTAMP. Copy of Drivers Code of Conduct. Complaints register.
B88	grades, turn paths, sight distance requirements in relation to landscaping and/ or fencing, aisle widths, aisle lengths, and parking bay dimensions) must be in accordance with AS2890.1-2004 Parking facilities Off-street car parking, AS2890.6-2009 Parking facilities Off-street parking for people with disabilities and AS2890.2-2002 Parking facilities Off-street commercial vehicle facilities for heavy vehicle usage. The Applicant is to locate any drainage infrastructure to support the Stage 2 development entirely within the development site and not within the roadway, unless agreed by TINSW and / or Liverpool City Council. The location of other existing and future utility and service infrastructure must be located outside the roadway being upgraded unless provision within the roadway is agreed by TINSW and / or Liverpool City Council with relevant Roads Act 1993 approval. Road design must incorporate any structures for fauna movement between the Georges River riparian corridor and the Boot Land, either under or below the road, that have been identified by the Management Plan as required under Condition B152. Note: See also Condition B2(I) and B152(d) Heavy vehicles used for haulage of imported fill or freight must not use Cambridge Avenue during	Construction Design Construction and operation Construction and	Not applicable. This OCMRP relates to operations only. Not applicable. This OCMRP relates to operations only. Confirm OTAMP details requirement.	Not applicable. This OCMRP relates to operations only. Not applicable. This OCMRP relates to operations only. Copy of approved OTAMP. Secretary approval of OTAMP. Copy of Drivers Code of Conduct.
B88	grades, turn paths, sight distance requirements in relation to landscaping and/ or fencing, aisle widths, aisle lengths, and parking bay dimensions) must be in accordance with AS2890.1-2004 Parking failities Off-street car parking, AS2890.6-2009 Parking facilities Off-street parking for people with disabilities and AS2890.2-2002 Parking facilities Off-street commercial vehicle facilities for heavy vehicle usage. The Applicant is to locate any drainage infrastructure to support the Stage 2 development entirely within the development site and not within the roadway, unless agreed by TiNSW and / or Liverpool City Council. The location of other existing and future utility and service infrastructure must be located outside the roadway being upgraded unless provision within the roadway is agreed by TiNSW and / or Liverpool City Council with relevant Roads Act 1993 approval. Road design must incorporate any structures for fauna movement between the Georges River riparian corridor and the Boot Land, either under or below the road, that have been identified by the Management Plan as required under Condition B152. Note: See also Condition B2(I) and B152(d) Heavy vehicles used for haulage of imported fill or freight must not use Cambridge Avenue during construction and operation of the development.	Construction Design Construction and operation	Not applicable. This OCMRP relates to operations only. Not applicable. This OCMRP relates to operations only. Confirm OTAMP details requirement. Inclusion of requirement in Drivers Code of Conduct.	Not applicable. This OCMRP relates to operations only. Not applicable. This OCMRP relates to operations only. Copy of approved OTAMP. Secretary approval of OTAMP. Copy of Drivers Code of Conduct. Complaints register.
B88	grades, turn paths, sight distance requirements in relation to landscaping and/ or fencing, aisle widths, aisle lengths, and parking bay dimensions) must be in accordance with AS2890.1-2004 Parking failities Off-street car parking, AS2890.6-2009 Parking facilities Off-street parking for people with disabilities and AS2890.2-2002 Parking facilities Off-street commercial vehicle facilities for heavy vehicle usage. The Applicant is to locate any drainage infrastructure to support the Stage 2 development entirely within the development site and not within the roadway, unless agreed by TiNSW and / or Liverpool City Council. The location of other existing and future utility and service infrastructure must be located outside the roadway being upgraded unless provision within the roadway is agreed by TiNSW and / or Liverpool City Council with relevant Roads Act 1993 approval. Road design must incorporate any structures for fauna movement between the Georges River riparian corridor and the Boot Land, either under or below the road, that have been identified by the Management Plan as required under Condition B152. Note: See also Condition B2(I) and B152(d) Heavy vehicles used for haulage of imported fill or freight must not use Cambridge Avenue during construction and operation of the development.	Construction Design Construction and operation Construction and	Not applicable. This OCMRP relates to operations only. Not applicable. This OCMRP relates to operations only. Confirm OTAMP details requirement. Inclusion of requirement in Drivers Code of Conduct.	Not applicable. This OCMRP relates to operations only. Not applicable. This OCMRP relates to operations only. Copy of approved OTAMP. Secretary approval of OTAMP. Copy of Drivers Code of Conduct. Complaints register.
B88	grades, turn paths, sight distance requirements in relation to landscaping and/ or fencing, aisle widths, aisle lengths, and parking bay dimensions) must be in accordance with AS2890.1-2004 Parking failities Off-street car parking, AS2890.6-2009 Parking facilities Off-street parking for people with disabilities and AS2890.2-2002 Parking facilities Off-street commercial vehicle facilities for heavy vehicle usage. The Applicant is to locate any drainage infrastructure to support the Stage 2 development entirely within the development site and not within the roadway, unless agreed by TiNSW and / or Liverpool City Council. The location of other existing and future utility and service infrastructure must be located outside the roadway being upgraded unless provision within the roadway is agreed by TiNSW and / or Liverpool City Council with relevant Roads Act 1993 approval. Road design must incorporate any structures for fauna movement between the Georges River riparian corridor and the Boot Land, either under or below the road, that have been identified by the Management Plan as required under Condition B152. Note: See also Condition B2(I) and B152(d) Heavy vehicles used for haulage of imported fill or freight must not use Cambridge Avenue during construction and operation of the development.	Construction Design Construction and operation Construction and	Not applicable. This OCMRP relates to operations only. Not applicable. This OCMRP relates to operations only. Confirm OTAMP details requirement. Inclusion of requirement in Drivers Code of Conduct.	Not applicable. This OCMRP relates to operations only. Not applicable. This OCMRP relates to operations only. Copy of approved OTAMP. Secretary approval of OTAMP. Copy of Drivers Code of Conduct. Complaints register.
B88	grades, turn paths, sight distance requirements in relation to landscaping and/ or fencing, aisle widths, aisle lengths, and parking bay dimensions) must be in accordance with AS2890.1-2004 Parking failities Off-street car parking, AS2890.6-2009 Parking facilities Off-street parking for people with disabilities and AS2890.2-2002 Parking facilities Off-street commercial vehicle facilities for heavy vehicle usage. The Applicant is to locate any drainage infrastructure to support the Stage 2 development entirely within the development site and not within the roadway, unless agreed by TiNSW and / or Liverpool City Council. The location of other existing and future utility and service infrastructure must be located outside the roadway being upgraded unless provision within the roadway is agreed by TiNSW and / or Liverpool City Council with relevant Roads Act 1993 approval. Road design must incorporate any structures for fauna movement between the Georges River riparian corridor and the Boot Land, either under or below the road, that have been identified by the Management Plan as required under Condition B152. Note: See also Condition B2(I) and B152(d) Heavy vehicles used for haulage of imported fill or freight must not use Cambridge Avenue during construction and operation of the development.	Construction Design Construction and operation Construction and	Not applicable. This OCMRP relates to operations only. Not applicable. This OCMRP relates to operations only. Confirm OTAMP details requirement. Inclusion of requirement in Drivers Code of Conduct.	Not applicable. This OCMRP relates to operations only. Not applicable. This OCMRP relates to operations only. Copy of approved OTAMP. Secretary approval of OTAMP. Copy of Drivers Code of Conduct. Complaints register.
B88	grades, turn paths, sight distance requirements in relation to landscaping and/ or fencing, aisle widths, aisle lengths, and parking bay dimensions) must be in accordance with AS2890.1-2004 Parking failities Off-street car parking, AS2890.6-2009 Parking facilities Off-street parking for people with disabilities and AS2890.2-2002 Parking facilities Off-street commercial vehicle facilities for heavy vehicle usage. The Applicant is to locate any drainage infrastructure to support the Stage 2 development entirely within the development site and not within the roadway, unless agreed by TiNSW and / or Liverpool City Council. The location of other existing and future utility and service infrastructure must be located outside the roadway being upgraded unless provision within the roadway is agreed by TiNSW and / or Liverpool City Council with relevant Roads Act 1993 approval. Road design must incorporate any structures for fauna movement between the Georges River riparian corridor and the Boot Land, either under or below the road, that have been identified by the Management Plan as required under Condition B152. Note: See also Condition B2(I) and B152(d) Heavy vehicles used for haulage of imported fill or freight must not use Cambridge Avenue during construction and operation of the development.	Construction Design Construction and operation Construction and	Not applicable. This OCMRP relates to operations only. Not applicable. This OCMRP relates to operations only. Confirm OTAMP details requirement. Inclusion of requirement in Drivers Code of Conduct.	Not applicable. This OCMRP relates to operations only. Not applicable. This OCMRP relates to operations only. Copy of approved OTAMP. Secretary approval of OTAMP. Copy of Drivers Code of Conduct. Complaints register. Copy of approved OTAMP. Secretary approval of OTAMP.
B88	grades, turn paths, sight distance requirements in relation to landscaping and/ or fencing, aisle widths, aisle lengths, and parking bay dimensions) must be in accordance with AS2890.1-2004 Parking failities Off-street car parking, AS2890.6-2009 Parking facilities Off-street parking for people with disabilities and AS2890.2-2002 Parking facilities Off-street commercial vehicle facilities for heavy vehicle usage. The Applicant is to locate any drainage infrastructure to support the Stage 2 development entirely within the development site and not within the roadway, unless agreed by TiNSW and / or Liverpool City Council. The location of other existing and future utility and service infrastructure must be located outside the roadway being upgraded unless provision within the roadway is agreed by TiNSW and / or Liverpool City Council with relevant Roads Act 1993 approval. Road design must incorporate any structures for fauna movement between the Georges River riparian corridor and the Boot Land, either under or below the road, that have been identified by the Management Plan as required under Condition B152. Note: See also Condition B2(I) and B152(d) Heavy vehicles used for haulage of imported fill or freight must not use Cambridge Avenue during construction and operation of the development.	Construction Design Construction and operation Construction and	Not applicable. This OCMRP relates to operations only. Not applicable. This OCMRP relates to operations only. Confirm OTAMP details requirement. Inclusion of requirement in Drivers Code of Conduct.	Not applicable. This OCMRP relates to operations only. Not applicable. This OCMRP relates to operations only. Copy of approved OTAMP. Secretary approval of OTAMP. Copy of Drivers Code of Conduct. Complaints register. Copy of approved OTAMP. Secretary approval of OTAMP.

	•			,
B91	The Applicant must:	Construction and	Confirm OTAMP includes consultation with ABB.	Consultation records.
	(a) consult with the owners/occupiers of the ABB site throughout construction and operation; (b) provide details of construction works adjacent to the ABB site prior those works occurring; and	operation	Confirm operational stormwater reporting includes consultation with	Copy of approved OTAMP.
	(c) ensure the proposal does not adversely impact overland flow paths or existing stormwater infrastructure		ARR	Copy of approved OTAMP.
	on the ABB site.		ADD.	Secretary approval of OTAMP.
				coordary approval or o main .
				Copy of approved Stormwater Infrastructure Operation Maintenance
				Plan.
				Secretary approval of SIOMP.
				Copy of approved Stormwater Quality Monitoring Program.
				oopy of approved eleminates equality membering i regians.
				Secretary approval of SOMP
B92	The Applicant must ensure that the construction and operation of the proposed development will not prevent	Construction and	Confirm OTAMP details requirement.	Copy of approved OTAMP.
	the public use of Moorebank Avenue to a standard commensurate to its use prior to the development. Note: Temporary closures or part closures and changes to the operation of Moorebank Avenue may occur for	operation	Monitoring and inspections.	Secretary approval of OTAMP.
	limited periods during construction as detailed in the Construction Traffic and Access Management Plan.		Information and inspections.	occietary approval of OTAIVII .
			Compliance reporting.	Complaints register.
				Inspection/ monitoring records.
				Cli
1		1		Compliance reports.
B93	The development is to be designed and operated so that:	Construction and	Confirm OTAMP details CoC requirements.	Copy of approved OTAMP.
	(a) all vehicles are wholly contained on site before being required to stop;	operation	2 / ann dotano oco roquiromono.	
	(b) adequate parking for heavy vehicles is provided on-site to accommodate any potential delays in schedule	I *	Monitoring and inspections.	Secretary approval of OTAMP.
	time;	ĺ		
	(c) heavy vehicles and bins associated with the development are not parked on local roads or footpaths in the			Complaints register.
	vicinity of the site; (d) all loading and unloading of materials is carried out on-site; and			Inspection/ monitoring records.
	(e) site roads accommodate buses, bus infrastructure and cyclist use for employees.			inspection/monitoring records.
	,,,,,,,,,,,,,,,,,,,,,,,,,,,,,,,,,,,,,,,			Compliance reports.
	RMS Supplementary Requirements		No. 11 To course to the	No. 11 To COMPANIE AND ADDRESS OF THE PARIE AN
B94	The civil design and Traffic Control Signal (TCS) plans for the upgrades identified in Table 1 of Condition B84 must be drawn by a suitably qualified person and endorsed by a suitably qualified practitioner.	Construction	Not applicable. This OCMRP relates to operations only.	Not applicable. This OCMRP relates to operations only.
	The designs must be in accordance with Austroads Guide to Road Design in association with relevant RMS			
	supplements (available on www.rms.nsw.gov.au). The certified copies of the TCS design and civil design			
	plans must be submitted to RMS for approval before the issue of a Construction Certificate and			
	commencement of road works.			
	RMS fees for administration, plan checking, civil works inspections and project management shall be paid by			
	the developer prior to the commencement of works.			
	the developer prior to the commencement of works.			
	the developer prior to the commencement of works.			
B95		Construction	Not applicable. This OCMRP relates to operations only.	Not applicable. This OCMRP relates to operations only.
B95	All documentation required under Condition B94 must be sent to development.sydney@rms.nsw.gov.au.	Construction	Not applicable. This OCMRP relates to operations only.	Not applicable. This OCMRP relates to operations only.
B95 B96	All documentation required under Condition B94 must be sent to development.sydney@rms.nsw.gov.au. RMS fees for administration, plan checking, civil works inspections and project management must be paid by	Prior to	Not applicable. This OCMRP relates to operations only. Not applicable. This OCMRP relates to operations only.	Not applicable. This OCMRP relates to operations only. Not applicable. This OCMRP relates to operations only.
	All documentation required under Condition B94 must be sent to development.sydney@rms.nsw.gov.au.	Prior to commencement of		
	All documentation required under Condition B94 must be sent to development.sydney@rms.nsw.gov.au. RMS fees for administration, plan checking, civil works inspections and project management must be paid by	Prior to		
B96	All documentation required under Condition B94 must be sent to development.sydney@rms.nsw.gov.au. RMS fees for administration, plan checking, civil works inspections and project management must be paid by the applicant before the commencement of road upgrades identified in Table 1 of Condition B84.	Prior to commencement of road upgrades	Not applicable. This OCMRP relates to operations only.	Not applicable. This OCMRP relates to operations only.
	All documentation required under Condition B94 must be sent to development.sydney@rms.nsw.gov.au. RMS fees for administration, plan checking, civil works inspections and project management must be paid by the applicant before the commencement of road upgrades identified in Table 1 of Condition B84. The applicant must enter into a Works Authorisation Deed (WAD) with RMS for the works identified in Table 1	Prior to commencement of		
B96	All documentation required under Condition B94 must be sent to development.sydney@rms.nsw.gov.au. RMS fees for administration, plan checking, civil works inspections and project management must be paid by the applicant before the commencement of road upgrades identified in Table 1 of Condition B84. The applicant must enter into a Works Authorisation Deed (WAD) with RMS for the works identified in Table 1 of Condition B84. The applicant must also dedicate as public road under the Roads Act 1993 the parts of Lot	Prior to commencement of road upgrades	Not applicable. This OCMRP relates to operations only.	Not applicable. This OCMRP relates to operations only.
B96	All documentation required under Condition B94 must be sent to development.sydney@rms.nsw.gov.au. RMS fees for administration, plan checking, civil works inspections and project management must be paid by the applicant before the commencement of road upgrades identified in Table 1 of Condition B84. The applicant must enter into a Works Authorisation Deed (WAD) with RMS for the works identified in Table 1	Prior to commencement of road upgrades	Not applicable. This OCMRP relates to operations only.	Not applicable. This OCMRP relates to operations only.
B96	All documentation required under Condition B94 must be sent to development.sydney@rms.nsw.gov.au. RMS fees for administration, plan checking, civil works inspections and project management must be paid by the applicant before the commencement of road upgrades identified in Table 1 of Condition B84. The applicant must enter into a Works Authorisation Deed (WAD) with RMS for the works identified in Table 1 of Condition B84. The applicant must also dedicate as public road under the Roads Act 1993 the parts of Lot 2 DP 1197707 (incorporating existing Moorebank Avenue) and any other land required to accommodate the road and intersection upgrade works (including associated pathways and services) identified in Table 1 of Condition B84. The WAD must provide for the dedication of the required land as public road under the Roads	Prior to commencement of road upgrades	Not applicable. This OCMRP relates to operations only.	Not applicable. This OCMRP relates to operations only.
B96	All documentation required under Condition B94 must be sent to development.sydney@rms.nsw.gov.au. RMS fees for administration, plan checking, civil works inspections and project management must be paid by the applicant before the commencement of road upgrades identified in Table 1 of Condition B84. The applicant must enter into a Works Authorisation Deed (WAD) with RMS for the works identified in Table 1 of Condition B84. The applicant must also dedicate as public road under the Roads Act 1993 the parts of Lot 2 DP 1197707 (incorporating existing Moorebank Avenue) and any other land required to accommodate the road and intersection upgrade works (including associated pathways and services) identified in Table 1 of Condition B84. The WAD must provide for the dedication of the required land as public road under the Roads Act 1993 as a pre-condition to practical completion of the road and intersection upgrade works being	Prior to commencement of road upgrades	Not applicable. This OCMRP relates to operations only.	Not applicable. This OCMRP relates to operations only.
B96	All documentation required under Condition B94 must be sent to development.sydney@rms.nsw.gov.au. RMS fees for administration, plan checking, civil works inspections and project management must be paid by the applicant before the commencement of road upgrades identified in Table 1 of Condition B84. The applicant must enter into a Works Authorisation Deed (WAD) with RMS for the works identified in Table 1 of Condition B84. The applicant must also dedicate as public road under the Roads Act 1993 the parts of Lot 2 DP 1197707 (incorporating existing Moorebank Avenue) and any other land required to accommodate the road and intersection upgrade works (including associated pathways and services) identified in Table 1 of Condition B84. The WAD must provide for the dedication of the required land as public road under the Roads Act 1993 as a pre-condition to practical completion of the road and intersection upgrade works being achieved under the WAD. A Construction Certificate cannot be issued for any part of the road and intersection	Prior to commencement of road upgrades	Not applicable. This OCMRP relates to operations only.	Not applicable. This OCMRP relates to operations only.
B96	All documentation required under Condition B94 must be sent to development.sydney@rms.nsw.gov.au. RMS fees for administration, plan checking, civil works inspections and project management must be paid by the applicant before the commencement of road upgrades identified in Table 1 of Condition B84. The applicant must enter into a Works Authorisation Deed (WAD) with RMS for the works identified in Table 1 of Condition B84. The applicant must also dedicate as public road under the Roads Act 1993 the parts of Lot 2 DP 1197707 (incorporating existing Moorebank Avenue) and any other land required to accommodate the road and intersection upgrade works (including associated pathways and services) identified in Table 1 of Condition B84. The WAD must provide for the dedication of the required land as public road under the Roads Act 1993 as a pre-condition to practical completion of the road and intersection upgrade works being achieved under the WAD. A Construction Certificate cannot be issued for any part of the road and intersection upgrade works unless a WAD has been entered into in compliance with this condition. The road and	Prior to commencement of road upgrades	Not applicable. This OCMRP relates to operations only.	Not applicable. This OCMRP relates to operations only.
B96	All documentation required under Condition B94 must be sent to development.sydney@rms.nsw.gov.au. RMS fees for administration, plan checking, civil works inspections and project management must be paid by the applicant before the commencement of road upgrades identified in Table 1 of Condition B84. The applicant must enter into a Works Authorisation Deed (WAD) with RMS for the works identified in Table 1 of Condition B84. The applicant must also dedicate as public road under the Roads Act 1993 the parts of Lot 2 DP 1197707 (incorporating existing Moorebank Avenue) and any other land required to accommodate the road and intersection upgrade works (including associated pathways and services) identified in Table 1 of Condition B84. The WAD must provide for the dedication of the required land as public road under the Roads Act 1993 as a pre-condition to practical completion of the road and intersection upgrade works being achieved under the WAD. A Construction Certificate cannot be issued for any part of the road and intersection upgrade works unless a WAD has been entered into in compliance with this condition. The road and intersection works identified in Table 1 of Condition B84 cannot be opened for use by traffic unless all	Prior to commencement of road upgrades	Not applicable. This OCMRP relates to operations only.	Not applicable. This OCMRP relates to operations only.
B96	All documentation required under Condition B94 must be sent to development.sydney@rms.nsw.gov.au. RMS fees for administration, plan checking, civil works inspections and project management must be paid by the applicant before the commencement of road upgrades identified in Table 1 of Condition B84. The applicant must enter into a Works Authorisation Deed (WAD) with RMS for the works identified in Table 1 of Condition B84. The applicant must also dedicate as public road under the Roads Act 1993 the parts of Lot 2 DP 1197707 (incorporating existing Moorebank Avenue) and any other land required to accommodate the road and intersection upgrade works (including associated pathways and services) identified in Table 1 of Condition B84. The WAD must provide for the dedication of the required land as public road under the Roads Act 1993 as a pre-condition to practical completion of the road and intersection upgrade works being achieved under the WAD. A Construction Certificate cannot be issued for any part of the road and intersection upgrade works unless a WAD has been entered into in compliance with this condition. The road and	Prior to commencement of road upgrades	Not applicable. This OCMRP relates to operations only.	Not applicable. This OCMRP relates to operations only.
B96	All documentation required under Condition B94 must be sent to development.sydney@rms.nsw.gov.au. RMS fees for administration, plan checking, civil works inspections and project management must be paid by the applicant before the commencement of road upgrades identified in Table 1 of Condition B84. The applicant must enter into a Works Authorisation Deed (WAD) with RMS for the works identified in Table 1 of Condition B84. The applicant must also dedicate as public road under the Roads Act 1993 the parts of Lot 2 DP 1197707 (incorporating existing Moorebank Avenue) and any other land required to accommodate the road and intersection upgrade works (including associated pathways and services) identified in Table 1 of Condition B84. The WAD must provide for the dedication of the required land as public road under the Roads Act 1993 as a pre-condition to practical completion of the road and intersection upgrade works being achieved under the WAD. A Construction Certificate cannot be issued for any part of the road and intersection upgrade works unless a WAD has been entered into in compliance with this condition. The road and intersection works identified in Table 1 of Condition B84 cannot be opened for use by traffic unless all	Prior to commencement of road upgrades	Not applicable. This OCMRP relates to operations only.	Not applicable. This OCMRP relates to operations only.
B96	All documentation required under Condition B94 must be sent to development.sydney@rms.nsw.gov.au. RMS fees for administration, plan checking, civil works inspections and project management must be paid by the applicant before the commencement of road upgrades identified in Table 1 of Condition B84. The applicant must enter into a Works Authorisation Deed (WAD) with RMS for the works identified in Table 1 of Condition B84. The applicant must also dedicate as public road under the Roads Act 1993 the parts of Lot 2 DP 1197707 (incorporating existing Moorebank Avenue) and any other land required to accommodate the road and intersection upgrade works (including associated pathways and services) identified in Table 1 of Condition B84. The WAD must provide for the dedication of the required land as public road under the Roads Act 1993 as a pre-condition to practical completion of the road and intersection upgrade works being achieved under the WAD. A Construction Certificate cannot be issued for any part of the road and intersection upgrade works unless a WAD has been entered into in compliance with this condition. The road and intersection works identified in Table 1 of Condition B84 cannot be opened for use by traffic unless all required land has been dedicated as public road in accordance with this condition. The Applicant is required to dedicate land as public road for the maintenance of the Traffic Control Signals	Prior to commencement of road upgrades	Not applicable. This OCMRP relates to operations only.	Not applicable. This OCMRP relates to operations only.
B96	All documentation required under Condition B94 must be sent to development.sydney@rms.nsw.gov.au. RMS fees for administration, plan checking, civil works inspections and project management must be paid by the applicant before the commencement of road upgrades identified in Table 1 of Condition B84. The applicant must enter into a Works Authorisation Deed (WAD) with RMS for the works identified in Table 1 of Condition B84. The applicant must also dedicate as public road under the Roads Act 1993 the parts of Lot 2 DP 1197707 (incorporating existing Moorebank Avenue) and any other land required to accommodate the road and intersection upgrade works (including associated pathways and services) identified in Table 1 of Condition B84. The WAD must provide for the dedication of the required land as public road under the Roads Act 1993 as a pre-condition to practical completion of the road and intersection upgrade works being achieved under the WAD. A Construction Certificate cannot be issued for any part of the road and intersection upgrade works unless a WAD has been entered into in compliance with this condition. The road and intersection works identified in Table 1 of Condition B84 cannot be opened for use by traffic unless all required land has been dedicated as public road in accordance with this condition.	Prior to commencement of road upgrades Construction	Not applicable. This OCMRP relates to operations only. Not applicable. This OCMRP relates to operations only.	Not applicable. This OCMRP relates to operations only. Not applicable. This OCMRP relates to operations only.
B96 B97	All documentation required under Condition B94 must be sent to development.sydney@rms.nsw.gov.au. RMS fees for administration, plan checking, civil works inspections and project management must be paid by the applicant before the commencement of road upgrades identified in Table 1 of Condition B84. The applicant must enter into a Works Authorisation Deed (WAD) with RMS for the works identified in Table 1 of Condition B84. The applicant must also declicate as public road under the Roads Act 1993 the parts of Lot 2 DP 1197707 (incorporating existing Moorebank Avenue) and any other land required to accommodate the road and intersection upgrade works (including associated pathways and services) identified in Table 1 of Condition B84. The WAD must provide for the dedication of the required land as public road under the Roads Act 1993 as a pre-condition to practical completion of the road and intersection upgrade works being achieved under the WAD. A Construction Certificate cannot be issued for any part of the road and intersection upgrade works unless a WAD has been entered into in compliance with this condition. The road and intersection works identified in Table 1 of Condition B84 cannot be opened for use by traffic unless all required land has been dedicated as public road in accordance with this condition. The Applicant is required to dedicate land as public road for the maintenance of the Traffic Control Signals and associated infrastructure; further details will be included as part of the WAD process.	Prior to commencement of road upgrades Construction Construction	Not applicable. This OCMRP relates to operations only. Not applicable. This OCMRP relates to operations only. Not applicable. This OCMRP relates to operations only.	Not applicable. This OCMRP relates to operations only. Not applicable. This OCMRP relates to operations only. Not applicable. This OCMRP relates to operations only.
B96	All documentation required under Condition B94 must be sent to development.sydney@rms.nsw.gov.au. RMS fees for administration, plan checking, civil works inspections and project management must be paid by the applicant before the commencement of road upgrades identified in Table 1 of Condition B84. The applicant must enter into a Works Authorisation Deed (WAD) with RMS for the works identified in Table 1 of Condition B84. The applicant must also dedicate as public road under the Roads Act 1993 the parts of Lot 2 DP 1197707 (incorporating existing Moorebank Avenue) and any other land required to accommodate the road and intersection upgrade works (including associated pathways and services) identified in Table 1 of Condition B84. The WAD must provide for the dedication of the required land as public road under the Roads Act 1993 as a pre-condition to practical completion of the road and intersection upgrade works being achieved under the WAD. A Construction Certificate cannot be issued for any part of the road and intersection upgrade works unless a WAD has been entered into in compliance with this condition. The road and intersection works identified in Table 1 of Condition B84 cannot be opened for use by traffic unless all required land has been dedicated as public road in accordance with this condition. The Applicant is required to dedicate land as public road for the maintenance of the Traffic Control Signals and associated infrastructure; further details will be included as part of the WAD process.	Prior to commencement of road upgrades Construction	Not applicable. This OCMRP relates to operations only. Not applicable. This OCMRP relates to operations only.	Not applicable. This OCMRP relates to operations only. Not applicable. This OCMRP relates to operations only.
B96 B97 B98 B99	All documentation required under Condition B94 must be sent to development.sydney@rms.nsw.gov.au. RMS fees for administration, plan checking, civil works inspections and project management must be paid by the applicant before the commencement of road upgrades identified in Table 1 of Condition B84. The applicant must enter into a Works Authorisation Deed (WAD) with RMS for the works identified in Table 1 of Condition B84. The applicant must also dedicate as public road under the Roads Act 1993 the parts of Lot 2 DP 1197707 (incorporating existing Moorebank Avenue) and any other land required to accommodate the road and intersection upgrade works (including associated pathways and services) identified in Table 1 of Condition B84. The WAD must provide for the dedication of the required land as public road uner the Roads Act 1993 as a pre-condition to practical completion of the road and intersection upgrade works being achieved under the WAD. A Construction Certificate cannot be issued for any part of the road and intersection upgrade works unless a WAD has been entered into in compliance with this condition. The road and intersection works identified in Table 1 of Condition B84 cannot be opened for use by traffic unless all required land has been dedicated as public road in accordance with this condition. The Applicant is required to dedicate land as public road for the maintenance of the Traffic Control Signals and associated infrastructure; further details will be included as part of the WAD process. Prior to any installation of temporary portable traffic signals and other traffic management measures on Moorebank Avenue or Anzac Road, the Applicant must obtain the relevant approvals from RMS.	Prior to commencement of road upgrades Construction Construction Construction	Not applicable. This OCMRP relates to operations only.	Not applicable. This OCMRP relates to operations only.
B96 B97	All documentation required under Condition B94 must be sent to development.sydney@rms.nsw.gov.au. RMS fees for administration, plan checking, civil works inspections and project management must be paid by the applicant before the commencement of road upgrades identified in Table 1 of Condition B84. The applicant must enter into a Works Authorisation Deed (WAD) with RMS for the works identified in Table 1 of Condition B84. The applicant must also dedicate as public road under the Roads Act 1993 the parts of Lot 2 DP 1197707 (incorporating existing Moorebank Avenue) and any other land required to accommodate the road and intersection upgrade works (including associated pathways and services) identified in Table 1 of Condition B84. The WAD must provide for the dedication of the required land as public road under the Roads Act 1993 as a pre-condition to practical completion of the road and intersection upgrade works being achieved under the WAD. A Construction Certificate cannot be issued for any part of the road and intersection upgrade works unless a WAD has been entered into in compliance with this condition. The road and intersection works identified in Table 1 of Condition B84 cannot be opened for use by traffic unless all required land has been dedicated as public road in accordance with this condition. The Applicant is required to dedicate land as public road for the maintenance of the Traffic Control Signals and associated infrastructure; further details will be included as part of the WAD process.	Prior to commencement of road upgrades Construction Construction	Not applicable. This OCMRP relates to operations only. Not applicable. This OCMRP relates to operations only. Not applicable. This OCMRP relates to operations only.	Not applicable. This OCMRP relates to operations only. Not applicable. This OCMRP relates to operations only. Not applicable. This OCMRP relates to operations only.
B96 B97 B98 B99	All documentation required under Condition B94 must be sent to development.sydney@rms.nsw.gov.au. RMS fees for administration, plan checking, civil works inspections and project management must be paid by the applicant before the commencement of road upgrades identified in Table 1 of Condition B84. The applicant must enter into a Works Authorisation Deed (WAD) with RMS for the works identified in Table 1 of Condition B84. The applicant must also dedicate as public road under the Roads Act 1993 the parts of Lot 2 DP 1197707 (incorporating existing Moorebank Avenue) and any other land required to accommodate the road and intersection upgrade works (including associated pathways and services) identified in Table 1 of Condition B84. The WAD must provide for the dedication of the required land as public road under the Roads Act 1993 as a pre-condition to practical completion of the road and intersection upgrade works being achieved under the WAD. A Construction Certificate cannot be issued for any part of the road and intersection works identified in Table 1 of Condition B84 cannot be opened for use by traffic unless all required land has been dedicated as public road in accordance with this condition. The Applicant is required to dedicate land as public road for the maintenance of the Traffic Control Signals and associated infrastructure; further details will be included as part of the WAD process. Prior to any installation of temporary portable traffic signals and other traffic management measures on Moorebank Avenue or Anzac Road, the Applicant must obtain the relevant approvals from RMS. All works associated with signposting along Moorebank Avenue must be approved by RMS.	Prior to commencement of road upgrades Construction Construction Construction Construction	Not applicable. This OCMRP relates to operations only. Not applicable. This OCMRP relates to operations only.	Not applicable. This OCMRP relates to operations only.
B96 B97 B98 B99	All documentation required under Condition B94 must be sent to development.sydney@rms.nsw.gov.au. RMS fees for administration, plan checking, civil works inspections and project management must be paid by the applicant before the commencement of road upgrades identified in Table 1 of Condition B84. The applicant must enter into a Works Authorisation Deed (WAD) with RMS for the works identified in Table 1 of Condition B84. The applicant must also dedicate as public road under the Roads Act 1993 the parts of Lot 2 DP 1197707 (incorporating existing Moorebank Avenue) and any other land required to accommodate the road and intersection upgrade works (including associated pathways and services) identified in Table 1 of Condition B84. The WAD must provide for the dedication of the required land as public road uner the Roads Act 1993 as a pre-condition to practical completion of the road and intersection upgrade works being achieved under the WAD. A Construction Certificate cannot be issued for any part of the road and intersection upgrade works unless a WAD has been entered into in compliance with this condition. The road and intersection works identified in Table 1 of Condition B84 cannot be opened for use by traffic unless all required land has been dedicated as public road in accordance with this condition. The Applicant is required to dedicate land as public road for the maintenance of the Traffic Control Signals and associated infrastructure; further details will be included as part of the WAD process. Prior to any installation of temporary portable traffic signals and other traffic management measures on Moorebank Avenue or Anzac Road, the Applicant must obtain the relevant approvals from RMS.	Prior to commencement of road upgrades Construction Construction Construction Construction	Not applicable. This OCMRP relates to operations only.	Not applicable. This OCMRP relates to operations only.
B96 B97 B98 B99	All documentation required under Condition B94 must be sent to development.sydney@rms.nsw.gov.au. RMS fees for administration, plan checking, civil works inspections and project management must be paid by the applicant before the commencement of road upgrades identified in Table 1 of Condition B84. The applicant must enter into a Works Authorisation Deed (WAD) with RMS for the works identified in Table 1 of Condition B84. The applicant must also dedicate as public road under the Roads Act 1993 the parts of Lot 2 DP 1197707 (incorporating existing Moorebank Avenue) and any other land required to accommodate the road and intersection upgrade works (including associated pathways and services) identified in Table 1 of Condition B84. The WAD must provide for the dedication of the required land as public road under the Roads Act 1993 as a pre-condition to practical completion of the road and intersection upgrade works being achieved under the WAD. A Construction Certificate cannot be issued for any part of the road and intersection upgrade works unless a WAD has been entered into in compliance with this condition. The road and intersection works identified in Table 1 of Condition B84 cannot be opened for use by traffic unless all required land has been dedicated as public road in accordance with this condition. The Applicant is required to dedicate land as public road for the maintenance of the Traffic Control Signals and associated infrastructure; further details will be included as part of the WAD process. Prior to any installation of temporary portable traffic signals and other traffic management measures on Moorebank Avenue or Anzac Road, the Applicant must obtain the relevant approvals from RMS. All works associated with signposting along Moorebank Avenue must be approved by RMS.	Prior to commencement of road upgrades Construction Construction Construction Construction	Not applicable. This OCMRP relates to operations only. Not applicable. This OCMRP relates to operations only.	Not applicable. This OCMRP relates to operations only.

B102	The Applicant must pay all costs incurred by Council and/ or RMS in relation to public road dedication of	Construction	Not applicable. This OCMRP relates to operations only.	Not applicable. This OCMRP relates to operations only.
	The Applicant must pay an costs incurred by Council and/ of RMS in relation to public road dedication of Commonwealth owned land.	Construction	Inot applicable. This Ocimer relates to operations only.	Not applicable. This OCMRP relates to operations only.
B103	The Applicant is required to negotiate and execute an Interface and Access Deed with RMS and the M5 Operator (Interlink Roads Pty Ltd) prior to road construction works commencing, to address matters including interface between the parties, access provisions, compensation arrangements, and traffic management for the road upgrade works carried out on Lots 3 and 4 in Deposited Plan 1063765.	Prior to road construction works commencing	Not applicable. This OCMRP relates to operations only.	Not applicable. This OCMRP relates to operations only.
B104	The Applicant is to ensure that the construction and operation of the proposed development will not prevent the ongoing use of Moorebank Avenue as a public road to a standard commensurate to its current use prior to the development. A staging plan should be submitted to RMS for approval, as part of the WAD package, to ensure adequate capacity is provided along Moorebank Avenue at all times, including a requirement to maintain two lanes open to traffic. The staging plan should provide details of how the road and intersection upgrade works tie into other road upgrades works approved under the MPE Stage1 and 2 SSD applications. Any temporary diversion works not located within the Moorebank Avenue roadway will require separate planning approval.	Construction and operation	Confirm OTAMP includes CoC requirement.	Copy of approved OTAMP. Secretary approval of OTAMP.
B105	There are to be no works undertaken by the Applicant within the RMS (M5 Motorway) land and no impact on RMS drainage infrastructure system or on adjoining Roads and Maritime assets, without the consent of the RMS and M5 Motorway Operator (Interlink).	At all times.	For reference.	For reference.
B106	The Applicant is to liaise with and obtain relevant approvals from RMS in relation to any proposed drainage and excavation works, erection of new and/ or maintenance of existing fencing on the M5 Motorway boundary, erection of new noise attenuation infrastructure, and any other construction works that may impact the M5 Motorway corridor. Note: Contact is to be made to Matthew Messina, Commercial Manager Motorway Partnerships and Planning on 02 8588 4119	Construction	Not applicable. This OCMRP relates to operations only.	Not applicable. This OCMRP relates to operations only.
B107	To ensure that Environment, Work Health and Safety laws are fully implemented within and near the MS Motorway corridor, the Applicant's staff/ contractors must be inducted into the M5 Motorway operator's (Interlink) corridor and fill out a Motorway Access Permit for site activities on or immediately adjoining M5 Motorway land, if work has to be undertaken from the M5 Motorway side. The Applicant may be required to complete a commercial agreement or bank undertaking that sufficiently mitigates the M5 Operator's (Interlink) risk.	Construction	Not applicable. This OCMRP relates to operations only.	Not applicable. This OCMRP relates to operations only.
B108	A Road Occupancy Licence is to be obtained from the Transport Management Centre for any works that may impact on traffic flows on Moorebank Avenue or the adjoining State road network during construction	Construction	Not applicable. This OCMRP relates to operations only.	Not applicable. This OCMRP relates to operations only.
B109	A construction zone will not be permitted on Moorebank Avenue without the express approval of RMS.	Construction	Not applicable. This OCMRP relates to operations only.	Not applicable. This OCMRP relates to operations only.
B110	Access is denied across the M5 Motorway corridor boundary and all buildings and structures are to be located wholly within the freehold property.	Construction	Not applicable. This OCMRP relates to operations only.	Not applicable. This OCMRP relates to operations only.
	Interim Operational Site Access			
B110A	Until operational access to the site is provided (that is, as part of the Moorebank Ave and Anzac Road intersection upgrades required under condition B84), the Applicant must ensure that the operational access point to the site is via the Chatham Avenue/Moorebank Avenue intersection, or any other alternative as agreed by Transport for NSW in writing. Note: Prior to the occupation of any warehouse on the site, the Applicant must undertake a pre-opening road safety audit of its interim operation site access, and incorporate the corrective actions outlined in that Road Safety Audit, under conditions B112A and B112C.	Operation	Confirm OTAMP identifies interim operational access is via Chatham Avenue/ Moorebank Avenue intersection, unless otherwise agreed. Inspections/ Compliance reporting.	Copy of approved OTAMP. Secretary approval of OTAMP. Inspection records and compliance reports.
B111	Road Safety Audit Prior to commencement of any works, the Applicant must undertake a Road Safety Audit for heavy vehicle movements associated with the importation of fill, for construction vehicle swept paths in and out of the development site via the proposed construction access points along Moorebank Avenue, and for motorists and construction vehicle movements along Moorebank Avenue during the staged road upgrade works identified in Table 1. The Road Safety Audit must be prepared by an independent TfNSW accredited road safety auditor in accordance with the relevant Austroads guidelines to identify any safety issues. The Road Safety Audit must consider road safety issues for the proposed construction access arrangements and affected vehicle movements.	Prior to construction	Not applicable. This OCMRP relates to operations only.	Not applicable. This OCMRP relates to operations only.
B112	The Applicant must recommend corrective actions for the identified safety issues and propose appropriate traffic management measures outlined in the Road Safety Audit (i.e. temporary traffic signals and other traffic management measures) in consultation and with the approval of the relevant road authority. Details on the proposed traffic management measures must be submitted to the Planning Secretary, TfNSW and RMS.	Prior to construction	Not applicable. This OCMRP relates to operations only.	Not applicable. This OCMRP relates to operations only.

				T
B112A	Prior to occupation of any warehouse on the site, the Applicant must undertake a pre-opening Road Safety	Prior to occupation	Confirm Road Safety Audit (RSA) has been undertaken prior to the	Copy of RSA.
	Audit for heavy vehicle movements associated with operation in and out of the development site via the operational access point to the site, and for motorists and construction vehicle movements along Moorebank		occupation of any warehouse.	Copy of road safety auditors independent TfNSW accreditation.
	Avenue. The Road Safety Audit must be prepared by an independent TfNSW accredited road safety auditor in		Confirm RSA undertaken by an independent TfNSW accredited	Copy or road salety additions independent his Sw accreditation.
	accordance with the relevant Austroads guidelines and TfNSW's Guidelines for Road Safety Audit Practices		road safety auditor in accordance with relevant guidelines.	
	to identify any safety issues. The Road Safety Audit must consider road safety issues for the proposed		3	
	operational access arrangements and affected vehicle movements.			
	Note: In accordance with condition B110A, the operational access point to the site is via the Chatham			
	Avenue/Moorebank Avenue intersection, or any other alternative as agreed by Transport for NSW in writing.			
B112B	Prior to occupation of any warehouse on the site, the Applicant must incorporate the corrective actions	Prior to occupation	Confirm any corrective actions arising from RSA are made with the	Copy of RSA.
	outlined in the pre-opening Road Safety Audit required under condition B112A in consultation with and with the prior approval of the relevant road authority. Details on the proposed corrective actions must be submitted		approval of the relevant road authority.	Record of approval of relevant road authority.
	to the Planning Secretary and TfNSW.		Confirm details of corrective actions submitted to Planning	Record of approval of felevant road additionty.
	a tro riamming coordary and rinovi.		Secretary and TfNSW.	Record of submission to Planning Secretary and TfNSW.
B112C	The Road Safety Audit required by condition B112A is not required if the applicant has completed the	Prior to occupation	For reference.	For reference.
2.120	Moorebank Avenue and Anzac Road intersection upgrades required under condition B84 prior to occupation	i noi to occupation	1 01 1010101100.	1 61 16161616
	of any warehouse on the site.			
	Construction Traffic and Access Management Plan			
B113	Prior to commencement of construction, the Applicant must prepare a Construction Traffic and Access Plan	Prior to	Not applicable. This OCMRP relates to operations only.	Not applicable. This OCMRP relates to operations only.
	(CTAMP) and submit it to the Planning Secretary for approval. The CTAMP must be prepared by a suitably	construction		
	qualified and experienced person(s) in consultation with Council, and must be endorsed by TfNSW and RMS.			
	T 07114D 46 4 60 0714D 4 11 0 11 0 11 11 11 11 11 11	B	NA ELIZABETH CONTRACTOR OF THE	NA THE THE COMPANY OF
B114	The CTAMP must form part of the CEMP required by Condition C2 and, in addition to the general management plan requirements listed in Condition C1, the CEMP must:	Prior to construction	Not applicable. This OCMRP relates to operations only.	Not applicable. This OCMRP relates to operations only.
	(a) detail the measures that are to be implemented to ensure road safety and network efficiency during	construction		
	construction;			
	(b) include a Heavy Vehicle Route Plan detailing:			
	(I) origin of imported fill,			
	(ii) destination of demolition material and spoil,			
	NSW Government 20 Moorebank Intermodal Precinct West - Stage 2			
	Department of Planning and Environment (SSD 7709) (iii) heavy vehicle routes to and from the site within the Campbelltown and Liverpool Local Government Areas			
	(LGAs), including compliance with the conditions of this consent including Condition B89, and			
	(iv) management system for over sized vehicles;			
	(c) access and parking arrangements; and			
	(d) detail procedures for notifying residents and the community of any potential traffic disruptions.			
B115	Two lanes (one in each direction) of traffic on Moorebank Avenue must be available at all times during	Construction	Not applicable. This OCMRP relates to operations only.	Not applicable. This OCMRP relates to operations only.
	construction, unless otherwise approved by RMS.			
B116	All construction vehicles must be contained wholly within the site and vehicles must enter the site before	Construction	Not applicable. This OCMRP relates to operations only.	Not applicable. This OCMRP relates to operations only.
	stopping.			
B117	All vehicles must enter and leave the site in a forward direction.	Construction	Not applicable. This OCMRP relates to operations only.	Not applicable. This OCMRP relates to operations only.
	Operational Traffic and Access Management Plan			
B118	Prior to commencement of operation, the Applicant must prepare an Operational Traffic and Access	Prior to operation	Confirm OTAMP prepared by suitable person(s).	An approved OTAMP.
1	Management Plan (OTAMP) and submit it to the Planning Secretary for approval. The OTAMP must be			
	prepared by a suitably qualified and experienced person(s) in consultation with Council(s), TfNSW and RMS.		Confirm OTAMP is prepared in consultation with Council, TfNSW	Records of consultation with Council, TfNSW and RMS.
			and RMS.	Secretary approval of OTAMP.
			Confirm OTAMP is submitted to Planning Secretary for approval.	Jedielary approvarior OTAIVIF.
B119	The OTAMP must form part of the OEMP and, in addition to the general management plan requirements listed	Prior to operation	Confirm OTAMP includes CoC requirements.	An approved OTAMP.
1 *	in Conditions C5 and C6, the OTAMP must:			
1	(a) detail numbers and frequency of truck movements, sizes of trucks, vehicle routes and hours of operation;			Secretary approval of OTAMP.
1	(b) detail access arrangements for the site to ensure road and site safety, and demonstrate there will be no			
	queuing on the road network;			
	(c) detail measures to ensure turning areas and internal access roads are kept clear of any obstacles,			
	including parked cars, at all times; and (d) set out a framework and procedures for data collection required to prepare the Biannual Trip Origin and			
	Destination Report required under Condition B120 including a main gate monitoring system (e.g. CCTV) to			
1	identify heavy vehicles turning right from the terminal site onto Moorebank Avenue, or turning left from			
		I		
1	Moorebank Avenue to the terminal site.			
	Moorebank Avenue to the terminal site.			
	Moorebank Avenue to the terminal site. Biannual Trip Origin and Destination Report			

B120	Each six months following commencement of operation, the Applicant must prepare a Biannual Trip Origin and Destination Report (in a format agreed with TRNSW and RMS) that advises: (a) the total number of actual and standard twenty foot equivalent shipping containers despatched and received during the period; (b) the number of actual and standard twenty foot equivalent shipping containers transported to and from the site by rail during the period; (c) actual hours of operation for the truck gate listing days and hours of operation; (d) records of vehicle numbers accessing the site including a record of heavy vehicle entry by date and approximate time; (e) direction of travel into and out of the site for light vehicle on a representative day; and (f) representative vehicle origins and destinations of all classes of vehicles and covering the intermodal terminal, the warehousing facility and any other uses such as the freight village. A copy of the report required under Condition B120 is to be submitted to the Planning Secretary, TRNSW and RMS within one month of its preparation.	6 monthly during operations	Confirm collection of data for BTODR preparation is occurring. Confirm Biannual Trip Origin and Destination Report is completed and cross checked against CoC requirements. Confirm report is submitted to Secretary, TfNSW and RMS within one month of its preparation.	Copy of Biannual Trip Origin and Destination Report. Record of submission of the report to the Secretary, TfNSW and RMS within the required timeframe.
	Traffic Audit			
B120A	A Traffic Audit of the development must be undertaken within 90 days of each of the trigger events identified in B120B, by an independent qualified person(s) approved by the Planning Secretary prior to the commencement of the Traffic Audit. The Traffic Audit must include, but not necessarily be limited to: (a) verification of actual traffic movements against condition A15A; (b) assessment of the traffic performance of the project against the predictions made in EIS, RtS and consolidated assessment clarification responses; (c) consideration of the results of the traffic monitoring during a representative period nominated by the auditor; (d) review of compliance with the approved access routes and performance measures prescribed under this consent; (e) consideration of any traffic-related issues raised by TfNSW and Council; and (f) findings and recommendations with respect to the traffic performance of the project and any additional	Within 90 days of trigger events	Confirm engagement of a suitably qualified person approved by the Planning Secretary. Confirm the traffic audit completed in accordance with these requirements.	Copy of the traffic audit report. Record of Planning Secretary approval of traffic auditor.
	measures that may be required to manage traffic associated with the project.			
B120B	Note: In accordance with condition R110A the operational access point to the site is via the Chatham Traffic Audits under condition B120A are required to be undertaken within 90 days of the following trigger events: (a) the MPW Stage 2 daily heavy vehicle movements reaching 1,000 heavy vehicle movements for the first time, (b) annual container freight throughput on the MPW Stage 2 site reaching each of the following: 50,000 TEU, 250,000 TEU and 500,000 TEU, (c) as may be directed by the Planning Secretary from time-to-time.	Within 90 days of trigger events	For reference.	For reference.
B120C	Within 28 days of conducting the Traffic Audit referred to under condition B120A of this consent, the Applicant must provide the Planning Secretary with a copy of the Traffic Audit report. If the Traffic Audit report identifies non-compliance with condition A15A, or with traffic predictions, approved access routes, or performance measures, the Applicant must detail what additional measures would be implemented to ensure compliance, clearly indicating who would implement these measures, when these measures would be implemented, and how the effectiveness of these measures would be measured and reported to the Planning Secretary. Notwithstanding the above, nothing permits the Applicant to exceed the traffic movements specified in condition A15A at any time and any non-compliance with condition A15A is a breach of this consent.	Within 28 days of conducting Traffic Audit	Confirm the provision of the traffic audit report to the Planning Secretary within the required timeframe. Confirm required additional detail provided where the audit identifies a non-compliance.	Copy of the traffic audit report. Record of submission in required timeframe.
B120D	Following consideration of the outcomes of the Traffic Audit and the Traffic Audit report referred to under conditions B120A and B120C of this consent, the Planning Secretary may require the Applicant to implement additional traffic mitigation, monitoring or management measures to address traffic impacts associated with the project. The Planning Secretary may require any or all of the measures identified in the Traffic Audit report, or other measures considered appropriate by the Planning Secretary (including additional local area traffic management measures or on-site traffic management controls) to be implemented. The Applicant must implement the measures required by the Planning Secretary may specify.	Operation	For reference.	For reference.
B121	Workplace Travel Prior to the issue of any Occupation Certificate, the Applicant must prepare a specific Workplace Travel Plan and submit it to the Planning Secretary for information. The Workplace Travel Plan must be developed in consultation with TRNSW and outline facilities and measures to promote public transport usage, including: (a) peak period and shift work responsive express buses to/ from the site and Liverpool Station via Moorebank Avenue and Newfudge Roads with frequency dependent on the development of the site; (b) peak period express buses to/ from the site and Holsworthy rail station via Anzac Road, Wattle Grove Drive and Heathcote Road with frequency dependent on the development of the site; and (c) consideration of extension of the 901 bus service and new bus stop locations if required.	Prior to issue of Occupation Certificate	Confirm WTP has been prepared in consultation with TfNSW. Confirm WTP contains CoC requirements. Confirm submission of WTP to Secretary.	Record of consultation with TfNSW. Copy of approved WTP. Record of WTP submission to Secretary. Copy of Occupation Certificate(s).

	The Applicant must provide an annual report on employee numbers to the Department, TfNSW and RMS, commencing one year after commencement of operation of the IMT facility and for up to 5 years from occupation of the final warehouse building.	Commencing one year after commencement of operation of the IMT facility and for up to 5 years from occupation of the final warehouse building	Confirm submission of annual report to Department, TiNSW and RMS.	Annual employee number report(s).	
F	The Applicant and each occupant/operator must implement the most recent version of the Workplace Travel Plan for the duration of the development.	At all times	Confirm each occupant/ operator receives a copy of the approved WTP. Maintain correspondence record of occupant/operators being made aware of WTP implementation record. Inclusion of WTP requirements in induction material.	A Workplace Travel Plan. Records of provision of most recent Workplace Travel Plan to all occupants/operators. Induction records.	
B124 f	Driver Code of Conduct The Applicant must prepare and submit a Driver Code of Conduct to the Secretary which includes the following measures to minimise impacts: (a) adherence to specified transport routes, including no heavy vehicle access to and from Cambridge Avenue; (b) acceptable delivery hours; (c) no extended periods of engine idling; (d) avoiding queuing in or around the site; (e) compliance with site speed limits; (f) limiting the need for reversing on site; and (g) consideration of the use of non-tonal movement alarms in place of reversing beepers or alternatives such as reversing cameras and proximity alarms, or a combination of these, where tonal alarms are not mandated by legislation.	Construction and Operation	Confirm Driver Code of Conduct contains CoC requirements. Confirm Driver Code of Conduct is submitted to the Planning Secretary.	A copy of the submitted Driver Code of Conduct. Record of submission of Driver Code of Conduct to the Secretary.	
	Construction Hours of Work The Applicant must comply with the hours detailed in Table 2.	Construction	Not applicable. This OCMRP relates to operations only.	Not applicable. This OCMRP relates to operations only.	
t ()	Except as permitted by an EPLI, activities resulting in highly noise intensive works (including impulsive or tonal noise emissions) must only be undertaken: (a) between the hours of 8:00 am to 5:00 pm Monday to Friday; (b) between the hours of 8:00 am to 1:00 pm Saturday; and (c) in continuous blocks not exceeding three hours each with a minimum respite from those activities and works of not less than one hour between each block. Note 1: For the purposes of this condition, 'continuous' includes any period during which there is less than a one hour respite between ceasing and recommencing any of the work that is the subject of this condition. Note 2: Section 4.42(1)(e) of the EP&A Act requires that an EPL be substantially consistent with this approval. Out-of-hours works considered under Condition B127 must be justified and include an assessment of mitigation measures.	Construction	Not applicable. This OCMRP relates to operations only.	Not applicable. This OCMRP relates to operations only.	
C	Construction outside of the hours identified in Condition B125 may be undertaken in any of the following circumstances:	Construction	Not applicable. This OCMRP relates to operations only.	Not applicable. This OCMRP relates to operations only.	
((((((((((((((((((((a) works that are inaudible at the nearest sensitive receivers; (b) by where a negotiated agreement has been arranged with affected receivers; (c) for the delivery of materials required outside these hours by the NSW Police Force or other authorities for safety reasons; (d) where it is required in an emergency to avoid the loss of lives, property or to prevent environmental harm; or (e) works associated with: i. the Moorebank Avenue/Anzac Road upgrade, the delivery of the rail link connection, and works required to be undertaken during rail corridor possession where they are undertaken in accordance with an Out-of-Hours Work Protocol under Condition B135; or ii. any other construction works on the site where they are undertaken Out-of Hours must be in accordance Blasting is not permitted on the site.	Construction	Not applicable. This OCMRP relates to operations only.	Not applicable. This OCMRP relates to operations only.	

B129	Prior to the commencement of operation of any part of the development, the Applicant must construct a 5 m	Prior to operation	Confirm operation commencement date.	Copy of confirmation.	
	high noise wall along the entire length of the western internal road as shown in Appendix 1 (as detailed in the				
	EIS and RtS Noise and Vibration Impact Assessment modelling).		Confirm noise wall in place prior to any operation.		
	Hours of Operation				
B130	The permitted hours of operation are detailed in Table 3.	Operation	Confirm working hours are included in OEMP.	An approved OEMP.	
			Confirm inclusion of working hours in inductions and toolbox talks.	Copy of induction documentation.	
			Periodic review of actual start and finish times.	Work start and finish logs.	
	The state of the s				
B131	Intermodal Terminal Operational Noise Limits The noise generated by the development must not exceed the noise limits in Table 4 which are generated by	Operation	Confirm noise monitoring requirements are included in ONMP.	A copy of the approved ONMP.	
	the overall precinct operations (defined as all activities approved for MPW and MPE).			', '	
			Confirm noise monitoring is being undertaken appropriately.	Copy of noise monitoring reports.	
			Compliance Reporting.	Compliance Reports.	
B132	Operation of Rail terminal, Locomotives and Wagons	Opposition	Confirm OFMD addresses CaC requirements	A serve of the energy of OFMD	
B132	Terminal and rail port shuttle operations must comply with the following: (a) best practice plant for the intermodal terminal facility, including electronic automated container handling	Operation	Confirm OEMP addresses CoC requirements.	A copy of the approved OEMP.	ļ
	equipment or equipment with equivalent sound power levels;		Compliance reporting.	Compliance reports.	
	(b) locomotives using the development must meet the air emissions standards and noise requirements as specified in the Moorebank Precinct East – Stage 1 Project: Best Practice Review (SSD 12_6766), prepared				
	by Arcadis dated 19 September 2017);				
	(c) wagons using the development must incorporate available best practice noise technologies, such as "one- piece" freight bogies or three-piece freight bogies fitted with cross-bracing or steering arms; and permanently				
	coupled 'multi-pack' steering wagons using Electronically Controlled Pneumatic (ECP) braking with a wire				
	based distributed power system (or better practice technology); (d) automatic rail lubrication equipment must be used in accordance with ASA Standard T HR TR 00111 ST				
	Rail Lubrication and top of rail friction modifiers, where required; and				
	(e) the rail cross sectional profile must be maintained in accordance with ETN-01-02 Rail Grinding Manual				
	for Plain Track to ensure the correct wheel/ rail contact position and hence to encourage proper rolling stock steering.				
B133	For all terminal and rail operations, a monitoring and performance management regime is to be established	Operation	Confirm inclusion of noise monitoring requirements in ONMP.	A copy of the approved ONMP.	
	in accordance with the conditions of this consent, including but not limited to the requirements of conditions B140-B143, with the objective of ensuring there is no deterioration in noise performance and continual		Periodic review of complaints register and incident register.	Incident reports and register.	
	improvement in rail noise outcomes from rail operations throughout the life of the development.		O man l'annua man antino	Occupation of the second of th	
			Compliance reporting.	Complaints register.	
				Compliance reports.	
	Construction Noise and Vibration Management Plan				
B134	Prior to commencement of construction, the Applicant must prepare a Construction Noise and Vibration	Construction	Not applicable. This OCMRP relates to operations only.	Not applicable. This OCMRP relates to operations only.	
	Management Plan (CNVMP) and submit it to the Planning Secretary for approval. The CNVMP must be consistent with the guidelines contained in the ICNG (DECC, 2009).				
B135	The CNVMP must form part of the CEMP required by Condition C2 and, in addition to the general	Construction	Not applicable. This OCMRP relates to operations only.	Not applicable. This OCMRP relates to operations only.	
	management plan requirements listed in Condition C1, the CNVMP must include: (a) identification of the work areas, site compounds and internal access routes;				
	(b) identification of the type and number of plant and equipment expected on site at the same time;				
	(c) details of construction activities and a construction program, including the identification of key noise and/ or vibration generating construction activities (based on representative construction scenarios) that have the				
	potential to generate noise and/ or vibration impacts on surrounding sensitive receivers, particularly				
	residential areas;				
	(d) identification of sensitive receivers (including heritage structures if relevant) and relevant construction noise management levels (NMLs) using the ICNG, vibration criteria using the Assessing Vibration: a				
	Technical Guide (DECC 2006) (for human exposure) and vibration limits set out in the German Standard DIN				
	4150-3: Structural Vibration effects of vibration on structures (for structural damage); (e) Identification of any construction activities predicted to exceed NMLs;				
	Note: The ICNG identifies 'particularly annoying' activities that require the addition of 5dB(A) to the predicted				
	level before comparing to the construction NML. (f) identification of feasible and reasonable measures to be implemented to minimise and manage				
	(f) identification of feasible and reasonable measures to be implemented to minimise and manage construction noise impacts, including, but not limited to, acoustic enclosures, erection of noise walls				
	(hoardings), respite periods; and				
	(g) an Out-of-hours Work Protocol for the assessment, management and approval of works, outside of the hours identified in Condition B125. The Out-of-hours Work Protocol must:				
	(I) detail an assessment of out-of-hours works against the relevant NMLs and vibration criteria,				
	(ii) provide detailed mitigation measures for any residual impacts (that is, additional to general mitigation				
	Operational Noise Management Plan				

B136	Prior to commencement of operation, the Applicant must prepare an Operational Noise Management Plan (ONMP) and submit it to the Planning Secretary for approval. The ONMP must be prepared by a suitably qualified and experienced person(s).	Operation	Confirm ONMP is prepared by a suitable person(s). Confirm ONMP is submitted to Planning Secretary for approval.	A copy of the approved ONMP. Secretary approval of ONMP.	
B137	The ONMP must for part of the OEMP and, in addition to the general management plan requirements listed in Conditions C5 and C6, the ONMP must include monitoring and reporting as required under Conditions B139, B140 and B141.	Operation	Confirm ONMP satisfied general management plan requirements in addition to monitoring and reporting requirements.	A copy of the approved ONMP. Secretary approval of ONMP.	
	Mechanical Plant and Other Noisy Equipment Monitoring				
B138	Prior to construction of the freight terminal, freight village and each warehouse, the Applicant must submit to the Secretary a Noise Assessment for Mechanical Plant and other noisy equipment to demonstrate that plant and equipment has been selected to meet the overall noise limits specified in Table 4.	Prior to construction of the freight terminal, freight village and each warehouse.	Not applicable. This OCMRP relates to operations only.	Not applicable. This OCMRP relates to operations only.	
B139	The Applicant must carry out noise monitoring of mechanical plant and other noisy equipment for a minimum period of one week where valid data is collected following operation/occupation of the freight terminal, freight village and each warehouse. The monitoring program must be carried out by a suitably qualified and experienced person(s) and a Monitoring Report for Mechanical Plant must be submitted to the Planning Secretary within two months of operation of the freight terminal and occupation of each tenancy to verify predicted mechanical plant and equipment noise levels.	Within 2 months of commencement of operation	Confirm suitably qualified and experienced person available to complete monitoring. Confirm submission of Monitoring Report for Mechanical Plant to Secretary within 2 months of operation commencing.	Monitoring Report(s) for Mechanical Plant. Record of submission to Secretary within the required timeframe.	
	Site Noise Monitoring and Reporting				
B140	Within 12 months of operation of the intermodal terminal facility, occupation of the first warehouse, 50% occupation of the site and 100% occupation of the site, or as otherwise agreed by the Planning Secretary, the Applicant must undertake Operational Noise Monitoring to compare actual noise performance of the project against predicted noise performance and prepare an Operational Noise Report to document this monitoring. The Report must include, but not necessarily be limited to: (a) noise monitoring to assess compliance with the predicted operational noise levels and the noise limits specified in Table 4; b) a validation by predictive modelling of the operational noise levels in terms of criteria and noise goals established in the Road Noise Policy (RNP, EPA, 2001); (c) sleep disturbance impacts compared to those determined in documents specified under Condition A3; (d) impacts associated with annoying characteristics such as prominent tonal components, impulsiveness, intermittency, irregularity and dominant low-frequency content; (e) methodology, location and frequency of noise monitoring undertaken, including monitoring sites at which project noise levels are ascertained, with specific reference to locations indicative of impacts on sensitive receivers; (f) any required recalibrations of the noise model taking into consideration factors such as actual traffic numbers and heavy vehicle proportions; (g) an assessment of the performance and effectiveness of applied noise mitigation measures together with a review and if necessary, reassessment of all feasible and reasonable mitigation measures; (h) identification of additional measures to those predicted in the documents specified under Condition A3, that would be implemented with the objective of meeting the criteria outlined in the RNP and NPI (EPA, 2017), including timing of implementation; (f) details of any complaints and enquiries received in relation to operational noise generated by the project between the date of commencement of operation and the dat	Within 12 months of commencement of operation	Confirm Operational Noise Monitoring is undertaken with 12 months of trigger events. Confirm Operational Noise Report is verified by a suitable expert. Confirm Operational Noise Report is submitted to the Planning Secretary and the EPA within 60 days of completing operational noise monitoring unless otherwise agreed.	An Operational Noise Report. Record of submission to the Secretary and EPA within the required timeframe.	
	Noise Impact Monitoring and Residual Noise Impact Mitigation Plan				

B140A	The Applicant is to conduct noise impact monitoring and residual noise impact mitigation in accordance with the following requirements: (a) the Applicant is to engage a Suitably Qualified and Experienced Acoustic Engineer to undertake a noise survey at R1 No.9 Casula Road, Casula (or an equivalent location if access is denied). Evidence of access being sought and access being sought and access being denied must be provided to the Planning Secretary before surveying is undertaken at an equivalent location; (b) the noise survey must be undertaken not less than three months and not more than six months from commencement of operation; (c) the noise survey is to be conducted in accordance with the Noise Policy for Industry ((NPfl) EPA 2017) to determine: i. the LAeq, 15 min noise level arising from use of the Precinct in the EPA-defined day, evening and night-time periods (excluding rail operations on the rail link); and	Operation	Conduct Traffic Audit within 90 days following trigger: (a) the MPW Stage 2 daily heavy vehicle movements reaching 1,000 heavy vehicle for the first time; (b) annual container freight throughput on the MPW Stage 2 site reaching each of the following: 50,000 TEU, 250,000 TEU and 500,000 TEU; (c) as may be directed by the Planning Secretary from time-to-time and where ongoing monitoring framework shows heavy vehicles visiting the Precinct have reached the established interim thresholds of 25%, 50% and 75% Monitor and record number of employees one year of	Traffic Certification.
	ii. the LAFmax noise level arising from use of the Precinct in the EPA-defined night-time period; (d) the noise survey must be both attended and unattended. The attended survey must be for a period of 4 contiguous hours in a single day, evening and night-time period conducted on days when the Precinct is likely to be operating at maximum capacity at the time. The unattended survey must be conducted for a period of 7 contiguous days not adversely affected by weather and must include the days of the attended surveys; (e) a copy of the results of the noise survey must be provided to the Planning Secretary for information within one month of completion of the survey; (f) if the noise survey identifies an exceedance arising from the use of the Precinct of the LAeq, 15 min and the LAmax noise limits specified in condition B104A (the residual noise impacts), the Applicant is to conduct as assessment as follows:		commencement of operation of IMT facility up to 5 years from the occupation of the final warehouse. Apply Traffic Certification for complying development for freight intermodal facilities, freight support facilities and warehouse or distribution centers.	
	 i. outlining and justifying the application of the approach to "sustained" exceedance having regard to the number of observed exceedances; ii. the identification of the likely source(s) of the residual noise impact; 			
	Bail Naise Manifesian and Banasting			
B141	Rail Noise Monitoring and Reporting The Applicant must install and maintain a rail noise monitoring system on the rail link at the commencement of operation to continuously monitor the noise from rail operations on the rail link. The system must capture the noise from each individual train passby noise generation event, and include information to identify:	Operation	Confirm installation and maintenance of rail noise monitoring system to include these requirements.	Records of installation/maintenance of rail noise monitoring equipment.
	(a) time and date of freight train passbys; (b) imagery or video to enable identification of the rolling stock during the day and night;		Confirm noise monitoring results are made available on website within set timeframes.	Records/copies of upload of results/ data on website.
	(c) LAeq(15hour) and LAeq(9hour) from rail operations; and (d) LAF(max) and SEL of individual train passbys, measured in accordance with ISO3095; or		Regular compliance checks / reports.	Compliance reporting.
	(e) other alternative information as agreed with, or required by, the Planning Secretary. The results from the noise monitoring system, must be publicly accessible from a website maintained by the Applicant. The noise results from each train must be available as live data on the website, unless unforeseen circumstances (i.e. a system malfunction) have occurred. The LAeq(15hour) and LAeq(9hr) results from each day must be available on the website within 1 hour of the period ending.			
B142	Prior to the commencement of operation, the Applicant must submit to the Planning Secretary for approval, justification supporting the appropriateness of the location for rail noise monitoring, including details of any alternative options considered and reasons for these being dismissed. The noise monitoring location(s) must be west of the MPW Stage 2 connection to the rail link constructed under MPE Stage 1.	Prior to operation	Confirm submission of justification evidence to Planning Secretary. Confirm ONMP identifies appropriate noise monitoring locations.	Record of submission to Planning Secretary. Copy of Secretary Approval.
B143	From the commencement of operation, the Applicant must provide an annual Rail Noise Monitoring Report to the Planning Secretary for a period of 5 years, or as otherwise agreed with the Planning Secretary. The Planning Secretary shall consider the need for further reporting following a review of the results for year 5. Note: the above rail noise monitoring and reporting conditions may be satisfied by the implementation of relevant monitoring and reporting conditions under the MPE Stage 1 consent.	Operation	Confirm annual submission of Rail Noise Monitoring Report to Planning Secretary.	Copy of dated submissions of Rail Noise Monitoring Report.
	Aboriginal Sites			
B144	A Salvage Strategy must be developed in consultation with OEH and with relevant Registered Aboriginal Parties prior to any impacts on Aboriginal objects and sites.	Prior to Construction	Not applicable. This OCMRP relates to operations only.	Not applicable. This OCMRP relates to operations only.
B145	The scar tree portions of Aboriginal sites MA6 & MA7 are to be removed by a qualified arborist and relocated to a suitable area identified in consultation with Registered Aboriginal Parties.	Prior to Construction	Not applicable. This OCMRP relates to operations only.	Not applicable. This OCMRP relates to operations only.
B146	Staged salvage excavation of selected areas should be conducted in consultation with Registered Aboriginal Parties. These stages include: (a) dispersed pits placed along transects within the Terrace PAD and the tertiary terrace (between MA10 and MA14 – refer to Figure 16-2 of the EIS); and (b) open area salvage excavation, targeting the artefact concentrations at MA10 and MA14, as well as any additional artefact concentrations identified during (a) above.	Construction	Not applicable. This OCMRP relates to operations only.	Not applicable. This OCMRP relates to operations only.

B147	Following completion of salvage, the Applicant must prepare an Aboriginal Cultural Heritage Salvage Report (ACHSR) in accordance with any guidelines and standards or OEH requirements. The report must include details of any archival recording, further archaeological research either undertaken or to be carried out, and archaeological excavations (with artefact analysis and identification of a final repository for finds) and be submitted to the Planning Secretary, OEH, relevant Council(s) and Registered Aboriginal Parties, where relevant, for information within 12 months after the completion of salvage works. Aboriginal Items or Objects	Construction	Not applicable. This OCMRP relates to operations only.	Not applicable. This OCMRP relates to operations only.	
B148	If any Aboriginal object of Aboriginal place is identified on site, or suspected to be on site (other than those identified in the EIS): (a) all work in the immediate vicinity of the object or place must cease immediately; (b) a 10 m wide buffer area around the object or place must be cordoned off; and (c) OEH must be contacted immediately.	At all times	Confirm inclusion of the unexpected finds protocol as part of the approved OEMP. Confirm content inclusion in training, induction and pre-work startups or toolbox talks. Review incident register.	A copy of the approved OEMP, including the UFP. Secretary approval of the OEMP including the UFP. Records of training, inductions, pre-work start-ups and toolbox talks. Compliance Reporting.	
B149	Work in the immediate vicinity may only recommence if: (a) the object or place is confirmed by OEH upon consultation with the Registered Aboriginal Parties, not to be an Aboriginal object or Aboriginal place; or (b) an Aboriginal Cultural Heritage Management Plan is prepared in consultation with the Registered Aboriginal Parties and OEH to include the object or place and appropriate measures in respect of it, and the Plan is approved by the Planning Secretary; or (c) OEH is satisfied as to the measures to be implemented in respect of the object or place and makes a written direction in that regard.	At all times	Where triggered, confirm written approval from OEH has been obtained.	An approved ACHMP, if triggered. Record of consultation with RAPs and OEH for ACHMP, if triggered. OEH satisfaction of implemented measures.	
B150	If any unexpected archaeological relics are uncovered: (a) all work in the immediate vicinity of the find must cease immediately; (b) OEH Heritage Division must be notified; (c) a suitably qualified and experienced archaeologist (e.g. project archaeologist) must record and assess the significance of the find with the results reported to the Planning Secretary, OEH Heritage Division, Council and the local Historical Society; and (d) where required, a Management Strategy is to be developed and implemented in consultation with the OEH Heritage Division.	At all times	Confirm inclusion of the unexpected finds protocol as part of the approved OEMP. Confirm content inclusion in training, induction and pre-work start-ups or toolbox talks. Review incident register.	A copy of the approved OEMP, including the UFP. Secretary approval of the OEMP including the UFP. Records of training, inductions, pre-work start-ups and toolbox talks. Compliance Reporting.	
B151	Work in the immediate vicinity of the find may only recommence on the advice of the project archaeologist.	At all times	Where triggered, confirm written approval from project archaeologist has been obtained.	Written approval to recommence works from project archaeologist, if triggered.	
B152	Biodiversity Prior to clearing of native vegetation, a Koala Management Plan (KMP) must be prepared by a suitably qualified person in consultation with OEH and be submitted to the Planning Secretary for approval. The KMP must: (a) make reference to A review of koala tree use across New South Wales (OEH 2018); (b) identify habitat corridors, of adequate dimensions to provide an adequate Koala habitat corridor as supported by a Koala specialist, to provide connectivity both within the Intermodal Precinct area and with other core koala habitat areas (i.e. to the south and to the west along Georges River); (c) include commitment to retain Koala use trees on site in line with phased earthworks (see e.g. Condition B40); (d) include details of structures to eliminate barriers to movement (presented by fences, roads, drainage culverts or pits, rail lines and the like) for koalas and other native fauna likely to use the site or habitat corridor; (e) include details on koala habitat rehabilitation/restoration within the identified habitat corridors; and (f) include other measures to minimise the risk of harm to koalas.	Prior to clearing native vegetation	Not applicable. This OCMRP relates to operations only.	Not applicable. This OCMRP relates to operations only.	
B153	Construction Flora and Fauna Management The Applicant must: (a) ensure that no more than 42.89 hectares of native vegetation is cleared for the development; and (b) before any work commences, install and maintain exclusion fencing along the riparian corridor and around any native vegetation not being removed as part of the development.	Construction	Not applicable. This OCMRP relates to operations only.	Not applicable. This OCMRP relates to operations only.	
B154	Prior to clearing of native vegetation, the Applicant must prepare a Construction Flora and Fauna Management Plan (CFFMP) and submit it to the Planning Secretary for approval. The CFFMP must be developed in consultation with OEH.	Prior to clearing native vegetation	Not applicable. This OCMRP relates to operations only.	Not applicable. This OCMRP relates to operations only.	

B155	The CFFMP must form part of the CEMP required by Condition C2 and, in addition to the general management plan requirements listed in Condition C1, the CFFMP must include the following: (a) measures to minimise the loss of key fauna habitat including tree hollows and koala feed trees; (b) measures to minimise the impacts on fauna on site; and (c) measures to ensure biodiversity values not intended to be impacted are protected including mapping of protected/ no-go' areas. Note: A version of the CFFMP is to be submitted prior to any clearing required to conduct remediation. In accordance with the definition of construction, that version of the CFFMP can be prepared and submitted for approval as a standalone document prior to any clearing required to conduct remediation, and a full CEMP does not need to be submitted at that point in time.	Construction	Not applicable. This OCMRP relates to operations only.	Not applicable. This OCMRP relates to operations only.
B156	Prior to removing/ clearing any vegetation or any demolition, pre-clearing surveys and inspections for threatened species, populations and ecological communities must be undertaken. The surveys and inspections, and any subsequent relocation of species and associated management measures, must be undertaken under the guidance of a suitably qualified and experienced ecologist.	Prior to construction	Not applicable. This OCMRP relates to operations only.	Not applicable. This OCMRP relates to operations only.
B157	Prior to any impact on the species to be offset, the Applicant must retire biodiversity credits specified in Table 5 and Table 6. The retirement of credits must be carried out in accordance with the NSW Biodiversity Offsets Policy for Major Projects (OEH 2014).	Prior to construction	Not applicable. This OCMRP relates to operations only.	Not applicable. This OCMRP relates to operations only.
B158	The Applicant: (a) may elect to retire biodiversity credits in conjunction with the retirement of biodiversity credits for other developments on the MPE or MPW developments, prior to the commencement of construction of this development, provided it is not inconsistent with Condition B157; and (b) is not required to retire credits for biodiversity impacts that it has already offset under another development consent, pending the provision of evidence of what credits were retired to offset which development.	At all times	Not applicable. This OCMRP relates to operations only.	Not applicable. This OCMRP relates to operations only.
	If any native flora or fauna is identified on site that has not been previously identified in the documents listed in Condition A3: (a) work must cease in the vicinity; (b) a buffer zone must be established in consultation with the project ecologist; (c) OEH must be notified; (d) appropriate mitigation measures must be determined in consultation with OEH (including relevant relocation measures); and (e) ecological monitoring and/ or biodiversity offset requirements must be updated, where required.	Construction	Not applicable. This OCMRP relates to operations only.	Not applicable. This OCMRP relates to operations only.
	Operational Flora and Fauna Management			
B160	Prior to commencement of operation an Operational Flora and Fauna Management Plan (OFFMP) must be prepared by a suitably qualified person in consultation with OEH and be submitted to the Planning Secretary for approval. The OFFMP must include: (a) monitoring, management and maintenance procedures for koala habitat corridors; and (b) management and maintenance of other measures and site operations to minimise the risk of harm to koalas and other native fauna.	Prior to operation	Confirm OFFMP is prepared by a suitably qualified person(s). Confirm OFFMP contains CoC requirements. Confirm OEH is consulted during OFFMP development. Confirm Secretary approval prior to operations commencing.	An approved OFFMP. Record of consultation with OEH. Secretary approval of OFFMP.
	Site Auditor			
B161	Prior to the commencement of any works, the Applicant must engage a Site Auditor accredited under the Contaminated Land Management Act 1997 NSW Site Auditor Scheme.	Prior to construction	Not applicable. This OCMRP relates to operations only.	Not applicable. This OCMRP relates to operations only.
B162	Per- and Polyfluoroalkyl Substances (PFAS) Contamination Prior to construction, the Applicant must provide the EPA with a copy of all reports to date relating to the assessment of per- and poly-fluoroalkyl substances (PFAS) undertaken for the development and in relation to contamination from the development.	Prior to construction	Not applicable. This OCMRP relates to operations only.	Not applicable. This OCMRP relates to operations only.
B163	Should the Applicant identify a potential risk to off-site receptors due to PFAS contamination, the Applicant must contact the EPA as soon as practicable to discuss requirements for community consultation.	Prior to construction/ Construction	Not applicable. This OCMRP relates to operations only.	Not applicable. This OCMRP relates to operations only.

B164	Prior to vegetation clearing: (a)the Applicant must identify contamination within vegetated areas and prepare options for remediation in those areas, with the objectives to: (I)retain vegetation to the greatest extent possible beyond the completion of remediation; (ii)minimise land disturbance in accordance with Condition B41; and (iii)not reduce the ability to provide connectivity and habitat corridors in accordance with Conditions B2 and B152; (b)where remediation requires prior vegetation clearing, an appropriate assessment of the impact of clearing on contaminated land must be prepared by a suitably qualified and experienced consultant; and (c)where contamination is identified as occurring within those areas where vegetation is proposed to be cleared, a Contamination Management Plan must be prepared in consultation with the Site Auditor detailing the location and nature of the contamination and the proposed remediation and/or management measures that will be undertaken to address the on-site and potential off-site impacts. A copy of the assessment required by Condition B164 above and any associated update of the CEMP	Prior to vegetation clearing 1 month prior to	Not applicable. This OCMRP relates to operations only. Not applicable. This OCMRP relates to operations only.	Not applicable. This OCMRP relates to operations only. Not applicable. This OCMRP relates to operations only.
	required must be provided to the Planning Secretary for approval one month before commencement of vegetation clearing. Evidence of consultation with the Site Auditor must be included.	vegetation clearing	Not applicable. This OCMRP relates to operations only.	Not applicable. This OCMRP relates to operations only.
	Remediation			
B166	Following vegetation clearing and prior to the commencement of other construction activities, the Applicant must complete remediation of the site in accordance with any relevant Remediation Action Plan (RAP) to the satisfaction of the Planning Secretary. The RAP must include options to remediate and/or manage PFAS impacted areas across the site, including the conservation area. The RAP must be submitted to the accredited site auditor and the NSW EPA for comment prior to implementation. If any amendments are required to the RAP, the amendments must be approved by an EPA accredited Site Auditor.	Prior to other construction works (other than vegetation clearing)	Not applicable. This OCMRP relates to operations only.	Not applicable. This OCMRP relates to operations only.
B167	Validation Report The Applicant must prepare a Validation Report for the Stage 1 development. The Validation Report must:	Prior to	Not applicable. This OCMRP relates to operations only.	Not applicable. This OCMRP relates to operations only.
	(a)be reviewed by an EPA accredited Site Auditor; (b)be prepared in accordance with the RAP and the Contaminated Sites: Guidelines for Consultants Reporting on Contaminated Sites (OEH, 2011); (c)include, but not be limited to: (l)comment on the extent and nature of the remediation undertaken, (ii)describe the location, nature and extent of any remainining contamination on site, (iii)sampling and analysis plan and sampling methodology, (iv)details of the volume of treated material emplaced within any remaining containment cell, (v)results of any validation sampling, compared to relevant guidelines/ criteria, and (vi)discussion of the suitability of the remediated areas for the intended future land uses described under SSD 5066 and SSD 7709 – Stage 2 (including for the raised landform and imported fill characteristics and the drainage outlet structures in the riparian corridor).	construction		
B168	A copy of the Validation Report must be provided to the Planning Secretary, EPA and the Certifying Authority prior to commencement of construction (other than the vegetation clearing required for remediation).	Prior to construction (other than vegetation clearing for remediation)	Not applicable. This OCMRP relates to operations only.	Not applicable. This OCMRP relates to operations only.
	Site Audit Statements			
B169	Upon completion of the remediation required in relation to Stage 1 (SSD 5066) and this development and prior to the commencement of construction (other than the vegetation clearing required for remediation) in relation to this approval (i.e. Stage 2 SSD 7709), the Applicant must submit to the Planning Secretary, a Site Audit Report and a Site Audit Statement A for the whole site, prepared in accordance with the NSW Contaminated Land Management - Guidelines for the NSW Site Auditor Scheme 2017, which demonstrates the site is suitable for its intended land uses under Stage 2 SSD 7709 including for the: (a)importation and placement of fill, (b)construction of a warehouse estate including warehouse buildings, (c)development of an intermodal terminal, and (d)protection of the conservation area including riparian corridor and biodiversity offset sites.	Prior to commencement of construction	Not applicable. This OCMRP relates to operations only.	Not applicable. This OCMRP relates to operations only.
B170	To ensure that no residual contaminated land on site is impacted by this approval, the requirements of Site Audit Statement A required by Condition B169 cannot be staged.	Construction	Not applicable. This OCMRP relates to operations only.	Not applicable. This OCMRP relates to operations only.

	Upon completion of importation and placement of fill and prior to construction of permanent built surface works, the Applicant must submit to the Planning Secretary, a Site Audit Report and a Site Audit Statement A for the whole site, prepared in accordance with the NSW Contaminated Land Management - Guidelines for the NSW Ste Auditor Scheme 2017, which demonstrates the site is suitable for its intended land uses under MPW Stage 2 SSD 7709.	Prior to construction of permanent built surface works	Not applicable. This OCMRP relates to operations only.	Not applicable. This OCMRP relates to operations only.
	Long Term Environmental Management Plan			
	Where remediation outcomes for the site require long term environmental management, a suitably qualified and experienced person must prepare a Long Term Environmental Management Plan (LTEMP), to the satisfaction of the Site Auditor. The plan must: (a) be submitted to the Planning Secretary and EPA prior to commencement of construction (other than vegetation clearing); and (b) pinclude, but not be limited to: (l) a description of the nature and location of any contamination remaining on site, (ii) provisions to manage and monitor any remaining contamination, including details of any restrictions placed on the land to prevent development over the containment cell, (iii) a description of the procedures for managing any leachate generated from the containment cell, including any requirements for testing, pumping, treatment and/or disposal, (iv)a description of the procedures for monitoring the integrity of the containment cell, (v)a surface and groundwater monitoring program, (vi)mechanisms to report results to relevant agencies, (vii)triggers that would indicate if further remediation is required, and (viii)details of any contingency measures that the Applicant is to carry out to address any ongoing contamination.	Prior to construction (other than vegetation clearing)	Confirm LTEMP contains CoC requirements. Confirm LTEMP submitted to Planning Secretary and EPA.	A copy of the approved LTEMP.
B173	The LTEMP must be registered on the title to the land.	Prior to construction (other than vegetation clearing)	Confirm LTEMP registered on the title to the land.	Title Registration of LTEMP.
	Unexpected Ordnance			
	Unexpected Ordnance (UXO), Exploded Ordnance (EO) and Exploded Ordnance Waste (EOW) protocols must be prepared by an UXO contractor listed on the Defence Panel of suitably qualified UXO consultants and contractors.	Prior to Construction	Not applicable. This OCMRP relates to operations only.	Not applicable. This OCMRP relates to operations only.
B175	UNEXPECTED FINDS PROTOCOL The CEMP required under Condition C2 must include an Unexpected Finds Protocol(s) for, but not limited to,	Prior to	Not applicable. This OCMRP relates to operations only.	Not applicable. This OCMRP relates to operations only.
	contamination, ordnances, Aboriginal sites, non-indigenous heritage and flora and fauna.	Construction	inot applicable. This COMRP relates to operations only.	постарріваліе. нів одмікт тегаев в ореганотів отпу.
D470	Hazards and Risks	0	O. F. O.	A (th
	The total quantities of dangerous goods present at any time within the development and transport movements to and from the development must be kept below the screening threshold quantities and movements listed in the Department's Hazardous and Offensive Development Guidelines Applying SEPP 33 (January 2011), with the exception of dangerous goods storage for Warehouses JR and JN.	Construction and Operation	Confirm OEMP contains CoC requirements. Confirm total quantities of dangerous goods kept below SEPP33 thresholds. Regular inspections / compliance reporting.	A copy of the approved OEMP. Record of quantities of dangerous goods kept on site. Compliance reports.
B176A	The storage of dangerous goods and combustible materials within Warehouses JR and JN must not exceed the maximum storage quantities listed in Table 7 at all times.	Operation	Confirm OEMP contains dangerous good storage requirements. Maintain records of dangerous goods and combustible materials.	An approved OEMP. Record of quantities of dangerous goods kept on site.

B176B	Prior to the commencement of construction, the pre-construction studies set out below must be completed: (a) a Fire Safety Study for Warehouse JR and/or Warehouse JN, covering the relevant aspects of the Department's Hazardous Industry Planning Advisory Paper No. 2, 'Fire Safety Study Guidelines' and the New South Wales Government's Best Practice Guidelines for Contaminated Water Retention and Treatment Systems. The study must be prepared in consultation with Fire and Rescue NSW. (b) a Final Hazards Analysis for Warehouse JR and/or Warehouse JN, consistent with the Department's Hazardous Industry Planning Advisory Paper No. 6, 'Hazard Analysis'. Construction of Warehouse JR or Warehouse JN, other than of preliminary works that are outside the scope	Prior to Construction	Not applicable. This OCMRP relates to operations only.	Not applicable. This OCMRP relates to operations only.	
	of the hazards studies, must not commence until the relevant study recommendations for the subject warehouse have been considered and, where appropriate, acted upon. The studies must be submitted to the Planning Secretary no later than one month prior to the commencement of construction of relevant warehouse to which they apply (other than preliminary works), or within such further period as the Planning Secretary may agree.				
B176C	Prior to the commissioning of Warehouse JR and Warehouse JN (or prior to the commissioning of the relevant warehouse, should the development be staged), the pre-commissioning plans and systems set out below must be completed: (a) a comprehensive Emergency Plan and detailed emergency procedures for the safety of all people outside Warehouse JR and/or Warehouse JN, who may be at risk from the warehouse/s. The plan must be consistent with the Department's Hazardous Industry Planning Advisory Paper No. 1, Emergency Planning'. (b) a document setting out a comprehensive Safety Management System covering all on-site operations and associated transport activities involving hazardous materials for Warehouse JR and/or Warehouse JN. The document must clearly specify all safety related procedures, responsibilities and policies, along with details of mechanisms for ensuring adherence to procedures. The Safety Management System shall be consistent with the Department's Hazardous Industry Planning Advisory Paper No. 9, "Safety Management". Records shall be kept on-site at all times and must be available for inspection by the Secretary upon request. Documentation must be submitted to the Planning Secretary no later than two months prior to the commencement of commissioning of the proposed development, or within such further period as the Planning Secretary may agree.	No later than 2 months prior to commissioning	Not applicable. This OCMRP relates to operations only.	Not applicable. This OCMRP relates to operations only.	
B176D	Twelve months after the commencement of operations of Warehouse JR and/or Warehouse JN, should the development be staged, and every five years thereafter, or at such intervals as Council may agree, a comprehensive Hazard Audit of the warehouse/s must be carried out and a report submitted to the Planning Secretary within one month of each audit. The audits must be carried out at the Applicant's expense by a qualified person or team, independent of the development, approved by the Planning Secretary prior to commencement of each audit. Hazard Audits must be consistent with the Department's Hazardous Industry Planning Advisory Paper No. 5, 'Hazard Audit Guidelines'. The audit report must be accompanied by a program for the implementation of all recommendations made in the audit report. If the deferral of the implementation of a recommendation is intended, reasons must be documented. The Applicant must comply with all reasonable requirements of the Planning Secretary in respect of the implementation of any measures arising from the reports submitted in respect of conditions B176B to B176D, within such time as the Planning Secretary may agree.		Confirm hazard audit requirements are included in the OEMP and Warehouse OEMPs. Confirm approval of auditor by Planning Secretary. Confirm hazard audits undertaken in accordance with the requirements. Records of implementation of any recommendations. For reference.	A copy of the approved OEMP and WOEMP(s). A copy of auditor approval by Planning Secretary. A copy of the hazard audit(s) and record of implementation of any recommendations. Record of submission to Planning Secretary.	
	The Applicant (the operator/ occupant of each premises) must store and handle all chemicals, fuels and oils, including Dangerous Goods as defined in the Australian Code for the Transport of Dangerous Goods by Road & Rail, in accordance with: (a) the requirements of all relevant Australian Standards; and (b) the NSW EPA's Storing and Handling of Liquids: Environmental Protection – Participant's Manual if the chemicals are liquids. In the event of an inconsistency between the requirements listed above in (a) and (b), the most stringent requirement must prevail to the extent of the inconsistency.	Operation	Confirm OEMP includes appropriate storage requirements. Confirm dangerous goods are stored and handled in accordance with these requirements. Maintain records of dangerous goods stored on site. Inspections and compliance reporting.	Copy of the site hazardous and contaminated materials management strategy. Copy of environmental inspections detailing storage of dangerous goods. Records of dangerous goods storage. Inspection and compliance reports.	

B178	Fuel stored on the site must only be used for the purposes of refueling IMT facility plant and equipment and	Operation	Confirm requirement is included in OEMP.	A copy of approved OEMP.
	locomotives.			
			Confirm fuel stored on site only used for refuelling IMT facility plant / equipment and locomotives.	Records or log of fuel storage locations / use on site.
				Inspection and Compliance report.
			Confirm above requirements included in tenancy agreements //leases.	
			neases.	
			Regular inspections / compliance reporting.	
B179	Prior to the occupation of each premises and in each instance of occupation by a new occupant, a statement	Operation	Confirm submission of statement to Planning Secretary.	Copy of submission to Planning Secretary.
	must be submitted to the Planning Secretary confirming that the premises will be operated so as to comply with the requirements of Conditions B176 and B177.			
B180	Waste Management The Applicant must assess and classify all liquid and non-liquid wastes to be taken off site in accordance with	Operation	Confirm OEMP includes requirements for waste to be assessed and	Copy of approved OEMP.
B 100	the latest version of EPA's Waste Classification Guidelines Part 1: Classifying Waste (EPA, 2014) and dispose	Operation	classified prior to being disposed at a licensed facility.	Сору от арргочей ОЕМГ.
	of all wastes to a facility that may lawfully accept the waste.			Waste classification records.
			Maintain waste classification records.	0. (
B181	All waste materials removed from the site must only be directed to a waste management facility or premises lawfully permitted to accept the materials.	Operation	Confirm OEMP includes requirements for waste to be disposed at a licensed facility.	Copy of approved OEMP.
	and the description in the state of the stat		,	Waste classification records.
			Maintain waste classification records.	Wate transportation records.
			Maintain waste transportation records.	vvate transportation records.
B182	The Applicant must obtain agreement from Council for the design of the waste storage area for each	Operation	Confirm agreement from Council has been obtained.	Copy of receival of approval from Council.
	warehouse where the waste collection service will be provided by Council.			
B183	The OEMP required under Condition C5 must include measures for waste management in accordance with	Operation	Confirm OEMP includes requirements for waste to be managed in	Copy of approved OEMP.
	the waste hierarchy set out in the EPA's NSW Waste Avoidance and Resource Recovery Strategy 2014-2021.		accordance with the waste hierarchy.	Waste classification records.
			Maintain waste classification records.	Waste diassilication records.
	CONSTRUCTION AND OPERATIONAL FACILITIES			
B184	Concrete Batching Plant The concrete batching plants must comply with the following criteria:	Construction	Not applicable. This OCMRP relates to operations only.	Not applicable. This OCMRP relates to operations only.
D104	(a)have a total production capacity less than 150 tones per day or 30,000 tones per year;	Construction	Not applicable. This Ocivity Telates to operations only.	Not applicable. This Colvin Felates to operations only.
	(b)only one concrete batching plant is to operate at any one time; and			
	(c)the first concrete batching plant must be disassembled immediately following commencement of operation of the second concrete batching plant.			
	or the second section of patients			
B185	The CEMP required under Condition C2 must include:	Construction	Not applicable. This OCMRP relates to operations only.	Not applicable. This OCMRP relates to operations only.
	(a)a drawing showing the location and layout of the two concrete batching plants including facilities for cementitious water treatment and connections to construction site water management and erosion and			
	sediment control structures;			
	(b)mitigation, monitoring and management procedures specific to the concrete batching plants that would be			
	implemented to minimise environmental and amenity impacts during both facility establishment and			
	operation; and			
	operation; and (c)timeframes for establishment of each of the batching plants.			
B186	(c)timeframes for establishment of each of the batching plants. Crushing Plant The CEMP required under Condition C2 must include mitigation, monitoring and management procedures	Construction	Not applicable. This OCMRP relates to operations only.	Not applicable. This OCMRP relates to operations only.
B186	(c)timeframes for establishment of each of the batching plants. Crushing Plant	Construction	Not applicable. This OCMRP relates to operations only.	Not applicable. This OCMRP relates to operations only.
B186	(c)timeframes for establishment of each of the batching plants. Crushing Plant The CEMP required under Condition C2 must include mitigation, monitoring and management procedures	Construction		
	(c)timeframes for establishment of each of the batching plants. Crushing Plant The CEMP required under Condition C2 must include mitigation, monitoring and management procedures specific to the crushing plant that would be implemented to minimise environmental and amenity impacts. The container wash down facility must: (a)include bunding to exclude wash area waste from the stormwater system;		Not applicable. This OCMRP relates to operations only. Confirm OEMP includes mitigations to minimise impacts from container wash down facility.	A copy of the approved OEMP.
	(c)timeframes for establishment of each of the batching plants. Crushing Plant The CEMP required under Condition C2 must include mitigation, monitoring and management procedures specific to the crushing plant that would be implemented to minimise environmental and amenity impacts. The container wash down facility must: (a)include bunding to exclude wash area waste from the stormwater system; (b)be designed and operated to avoid overspray from foams, detergents, mud or fugitive emissions outside		Confirm OEMP includes mitigations to minimise impacts from container wash down facility.	
	(c)timeframes for establishment of each of the batching plants. Crushing Plant The CEMP required under Condition C2 must include mitigation, monitoring and management procedures specific to the crushing plant that would be implemented to minimise environmental and amenity impacts. The container wash down facility must: (a)include bunding to exclude wash area waste from the stormwater system;		Confirm OEMP includes mitigations to minimise impacts from	A copy of the approved OEMP.
	(c)timeframes for establishment of each of the batching plants. Crushing Plant The CEMP required under Condition C2 must include mitigation, monitoring and management procedures specific to the crushing plant that would be implemented to minimise environmental and amenity impacts. The container wash down facility must: (a)include bunding to exclude wash area waste from the stormwater system; (b) be designed and operated to avoid overspray from foams, detergents, mud or fugitive emissions outside wash down bays; (c)include oily water separation, water treatment and recycling; and		Confirm OEMP includes mitigations to minimise impacts from container wash down facility.	A copy of the approved OEMP.
	(c)timeframes for establishment of each of the batching plants. Crushing Plant The CEMP required under Condition C2 must include mitigation, monitoring and management procedures specific to the crushing plant that would be implemented to minimise environmental and amenity impacts. The container wash down facility must: (a)include bunding to exclude wash area waste from the stormwater system; (b)be designed and operated to avoid overspray from foams, detergents, mud or fugitive emissions outside wash down bays;		Confirm OEMP includes mitigations to minimise impacts from container wash down facility.	A copy of the approved OEMP.

	All plant and equipment used on site, or to monitor the performance of the development must be: (a)maintained in a proper and efficient condition; and	Operation	Confirm OEMP includes requirements for plant and equipment maintenance.	Copy of approved OEMP.	
	(b)operated in a proper and efficient manner.		Confirm environmental management review process includes these	Compliance reports.	
			requirements.	Copy of Maintenance Schedule and maintenance records.	
			Regular inspections and copies of maintenance reports / compliance reporting.		
	BUSHFIRE RISK MANAGEMENT				
B189	Bushfire asset protection zones must not be within the riparian corridor as defined in Condition B2 other than	Construction and	Confirm BRMP developed includes these requirements.	Copy of the approved BMRP.	
	within areas greater than 40m from top of bank as determined in accordance with condition B2 where evidence is provided to the satisfaction of the Planning Secretary that riparian vegetation, and any trees over 3m in height, will be retained.	Operation		Copy of approved Operational ERP.	
B190	The entire site must be managed as an inner protection area (IPA) as outlined within section 4.1.3 and	Construction and	Confirm BRMP developed includes these requirements.	Copy of the approved BMRP.	
		Operation	·		
	Standards for asset protection zones.			Copy of approved Operational ERP.	
B191	An updated Bushfire Risk Management Plan must be prepared by a suitably qualified person(s) demonstrating that the bushfire asset protection zones can be contained wholly within the development area	Construction and Operation	Confirm Bushfire Risk Management Plan is prepared by suitably qualified person(s).	Copy of Bushfire Risk Management Plan.	
	and that management of the inner protection zone will not impact on the proposed Biodiversity Offset Area.	Operation		Copy of dated submission to Planning Secretary.	
	The Bushfire Risk Management Plan must be submitted to the Planning Secretary prior to construction of permanent built surface works.		Confirm submission of plan to Planning Secretary before this timeframe.	Copy of approved Operational ERP.	
B192		Construction and	Confirm ERP developed includes these requirements.	Copy of approved Operational ERP.	
	for the requirement for through-access.	Operation	Confirm environmental management review process includes these		
			requirements.		
B193	The provision of water, electricity and gas must comply with section 4.1.3 of Planning for Bush Fire Protection (RFS, 2006).	Construction and Operation	Confirm ERP developed includes these requirements.	Copy of approved Operational ERP.	
	(KFS, 2006).	Operation	Confirm environmental management review process includes these		
			requirements.		
	EMERGENCY RESPONSE				
B194	Prior to the commencement of construction and operation, the Applicant must prepare an Emergency	Prior to	Confirm preparation of an Emergency Response Plan(s).	Copy of approved Operational ERP.	
	Response Plan(s) covering, but not limited to, flooding and bushfire. The Emergency Response Plan(s) must be consistent with Australian Standard AS3745 2010 Planning for Emergencies in Facilities and include	Construction and Operation	Confirm review process includes checklist against Australian		
	details of:	Operation	Standard AS3745 2010.		
	(a)assembly points and evacuation routes;				
	(b)evacuation and refuge protocols; and (c)awareness training for employees and contractors.				
B195	The Bushfire Emergency and Evacuation Management Plan must:	Construction and	Confirm Bushfire Emergency Management Plan is prepared by	Copy of Bushfire Emergency Management Plan.	
	(I)be prepared by a suitably qualified and experienced person(s),	Operation	suitable person(s).	Convert detail authorization to Planning Constitute NOW Day 17	
	(ii) be consistent with the Development Planning – A Guide to Developing a Bush Fire Emergency Management and Evacuation Plan (RFS, 2014); and		Confirm Bushfire Emergency Management Plan review process	Copy of dated submission to Planning Secretary, NSW Rural Fire Service, Council and Certifying Authority.	
	(iii)a copy of the Operational Bushfire Emergency Evacuation Management Plan must be submitted to the		includes checklist against these requirements.		
	Planning Secretary, NSW Rural Fire Service, Council and the Certifying Authority prior to occupation.		Confirm submission to Planning Secretary, NSW Rural Fire Service,	Record of occupancy date.	
			Council and Certifying Authority.		
	TENANCY ACTIVITIES				
B196	Prior to occupancy of any freight village or warehouse tenancy, and every subsequent occupation of these	Operation	Confirm all new tenancy agreements include a compliance check	Copy of submission to Planning Secretary.	
	tenancies, details of the tenant and occupation activity is to be submitted to the Planning Secretary		against A17 and A20 prior to occupation.		
	demonstrating that the proposed activity complies with Conditions A17 and A20.		Confirm details of tenant and occupation activity submitted to	Copy of dated occupancies of freight villages and warehouses.	
			Secretary (detailing compliance with A17 and A20) prior to any		
			freight village or warehouse tenancy and subsequent occupations.		
FA	V SSD-10431] Note: Notice of Modification - SSD7709 - Clause 97 (1) of the Regulation.				
	Amenice by Soci - 1443 1700c - 1443 1700c - 1445 1700c - 1445 1455 1445 14				

SSD-7709-Mod-1 (Building Height Increase). Determined 24/12/2020 SSD-7709-Mod-2. Determined 30/09/2021.

Approval	Condition	Timing	Monitoring methodology	Evidence and comments	Compliance Status
	Requirement				Compliant
	ironmental Management, Reporting and Auditing				Non-Compliant
	ENVIRONMENTAL MANAGEMENT				Not Triggered
	Management Plan Requirements				
C1	Management Plan Requirements Management plans required under this consent must be prepared in accordance with relevant guidelines, and include: (a) detailed baseline data; (b) details of: (l) the relevant statutory requirements (including any relevant approval, licence or lease conditions); (ii) any relevant limits or performance measures and criteria; and (iii) the specific performance indicators that are proposed to be used to judge the performance of, or guide the implementation of, the development or any management measures; (c) a description of the measures to be implemented to comply with the relevant statutory requirements, limits, or performance measures and criteria; (d) a program to monitor and report on the: (i)impacts and environmental performance of the development; (ii) effectiveness of the management measures set out pursuant to paragraph (c) above; (e) a contingency plan to manage any unpredicted impacts and their consequences and to ensure that ongoing impacts reduce to levels below relevant impact assessment criteria as quickly as possible; (f) a program to investigate and implement ways to improve the environmental performance of the development over time; (g) a protocol for managing and reporting any: (l) inclient and any non-compliance (specifically including any exceedance of the impact assessment criteria and performance criteria); (iii) complaint; (iii) complaint; (iii) failure to comply with statutory requirements; (h) rotes and responsibilities for implementing the plan; and (f) a protocol for periodic review of the plan. Note: The Planning Secretary may waive some of these requirements if they are unnecessary or unwarranted for	At all times	Review content of management plans to confirm required elements are satisfied.	Copy of approved management plans.	Not Higgered
C2	Note: The Planning Secretary may waive some of these requirements if they are unnecessary or unwarranted for particular management plans CONSTRUCTION ENVIRONMENTAL MANAGEMENT PLAN The Applicant must prepare a Construction Environmental Management Plan (CEMP) in accordance with the requirements of condition C1 and submit it to the Planning Secretary for approval.	Prior to construction	Not applicable. This OCMRP relates to operations only.	Not applicable. This OCMRP relates to operations only.	
C3	As part of the CEMP required under Condition C2 of this consent, the Applicant must include the following: (a)Soil and Water Management Plan (see Condition B39); (b)Acid Sulfate Soils Management Plan (see Condition B39); (c)Construction Traffic and Access Management Plan (see Condition B113); (d)Construction Noise and Vibration Management Plan (see Condition B134); (e)Out-of-hours Work Protocol (see Condition B135(g)); (f)Construction Flora and Fauna Management Plan (see Condition B154); and (g)Unexpected Finds Protocol(s) (see Condition B175).		Not applicable. This OCMRP relates to operations only.	Not applicable. This OCMRP relates to operations only.	
C4	The Applicant must: (a)not commence construction of the development until the CEMP is approved by the Planning Secretary; and (b)carry out the construction of the development in accordance with the CEMP approved by the Planning Secretary and as revised and approved by the Planning Secretary from time to time.	Prior to construction	Not applicable. This OCMRP relates to operations only.	Not applicable. This OCMRP relates to operations only.	
	OPERATIONAL ENVIRONMENTAL MANAGEMENT PLAN	81	2 1 1 1 1 (2512) 52 (6 1	0 (50); 6 3	
C5	The Applicant must prepare an Operational Environmental Management Plan (OEMP) in accordance with the requirements of condition C1 and submit it to the Planning Secretary for approval.	Prior to operation	Record submission of OEMP to ER for confirmation of consent consistency. Record of ER confirmation. Record submission of OEMP to Secretary for approval. Record of approval of OEMP from Secretary.	Copy of ER written confirmation. Copy of Secretary approval. Copy of approved OEMP.	

C6	As part of the OEMP required under Condition C5 of this consent, the Applicant must include the following: (a)describe the role, responsibility, authority and accountability of all key personnel involved in the environmental management of the development; (b)describe the procedures that would be implemented to: (l)keep the local community and relevant agencies informed about the operation and environmental performance of the development; (iii)recaive, handle, respond to, and record complaints; (iii)resolve any disputes that may arise; (iv)respond to any non-compliance; (v)respond to emergencies; and (c)include the following environmental management plans: (l)Operational Traffic and Access Management Plan (see Condition B118); (iii)Stormwater Unality Monitoring Program (see Condition B32); (iv)Landscape Vegetation Management Plan (see Condition B182); (v)Operational Traffic and Access Management Plan (see Condition B185); (vi)Operational Traffic and Access Management Plan (see Condition B186).	Prior to operation	Review content of OEMP to confirm it accords with requirements.	Copy of ER written confirmation. Copy of Secretary approval. Copy of approved OEMP.	
C7	The Applicant must: (a)not commence operation until the OEMP is approved by the Planning Secretary; and (b)operate the development in accordance with the OEMP approved by the Planning Secretary (and as revised and approved by the Planning Secretary from time to time).	Prior to operation	Confirm commencement date of operation. Confirm approval of CEMP prior to commencement of operation.	Correspondence to the Planning Secretary submitting documentation. Copy of Secretary OEMP approval.	
	REVISION OF STRATEGIES. PLANS AND PROGRAMS				
C8	Within three months of: (a)the submission of an incident report under Condition C10; (b)the submission of an Independent Audit under Condition C17; (c)the approval of any modification of the conditions of this consent; or (d)the issue of a direction of the Planning Secretary under Condition A3(b) which requires a review, the strategies, plans and programs required under this consent must be reviewed, and the Department must be notified in writing that a review is being carried out.	At all times	Review application of triggers for review of strategies, plans and programs. Confirm any required review has been undertaken within the three month timeframe. Confirm the Department has been notified in writing that a review is being carried out.	Copy of incident register. Copy of completed Independent Audits. Compliance reports. Copy of approved CoC modifications. Copy of Planning Secretary Directions. Written correspondence with the Department notifying of a review.	
Сэ	If necessary to either improve the environmental performance of the development, cater for a modification or comply with a direction, the strategies, plans and programs required under this consent must be revised, to the satisfaction of the Planning Secretary. Where revisions are required, the revised document must be submitted to the Planning Secretary for approval within six weeks of the review. Note:This is to ensure strategies, plans and programs are updated on a regular basis and to incorporate any recommended measures to improve the environmental performance of the development.:	At all times	Identify any revised documentation subject to this condition and CoC C8. Confirm submission of any revised documentation to ER for confirmation of consent consistency. ER confirmation of revision consistency. Confirm the submission of any revised strategies, plans or programs to the Planning Secretary in the required timeframe. Confirm receipt Planning Secretary Approval.	Copy of revised documentation triggered by CoC C8 or C9. Correspondence demonstrating submission of revised documentation to ER. Correspondence from ER confirming revised documentation is consistent with CoC. Correspondence demonstrating submission of revised documentation to the Planning Secretary within the specified timeframe. Correspondence from the Department approving revised documentation.	
	Incident Notification, Reporting and Response				
C10	The Department must be notified in writing to compliance@planning.nsw.gov.au immediately after the Applicant becomes aware of an incident. The notification must identify the development (including the development application number and the name of the development), and set out the location and nature of the incident. Subsequent notification requirements must be given and reports submitted in accordance with the requirements set out in Appendix 3.	At all times	Review of incident register. Incident notification and reporting.	Copy of completed incident reports. Correspondence to Planning Secretary providing incident notification.	
	New Occupillation Mariffeet Com				
	Non-Compliance Notification				

C11	The Department must be notified in writing to compliance@planning.nsw.gov.au within seven days after the Applicant becomes aware of any non-compliance. A non-compliance notification must identify the development and the application number for it, set out the condition of consent that the development is non-compliant with, the way in which it does not comply and the reasons for the non-compliance (if known) and what actions have been, or will be, undertaken to address the non-compliance.	Within 7 days of any non-compliance	Confirm OEMP contains notification requirements. Review incident reports and incident register. Review complaints register. Confirm OEMP contains notification requirements. Review incident reports and incident register. Review complaints register.	Copy of approved OEMP. Incident reports. Incident register. Complaints register. Record of correspondence/notifications with the Department regarding any incidents. Compliance Reporting. Copy of approved OEMP. Incident reports. Incident register. Complaints register.
				Record of correspondence/notifications with the Department regarding any incidents.
C13	A non-compliance which has been notified as an incident does not need to also be notified as a non-compliance.	At all times	For reference.	For reference.
C14	Compliance Reporting No later than six weeks before the date notified for the commencement of construction and operation, a Construction Compliance Monitoring and Reporting Program and Operational Compliance Monitoring and Reporting Program respectively, prepared in accordance with the Compliance Reporting Post Approval Requirements (Department 2018) must be submitted to the Department and the Certifying Authority. Compliance Reports of the project must be carried out in accordance with the Compliance Reporting Post Approval Requirements (Department 2018). The Applicant must make each Compliance Report publicly available no later than 60 days after submitting it to the Department and notify the Department and the Certifying Authority in writing at least seven days before this is done. Notwithstanding the requirements of the Compliance Reporting Post Approval Requirements (Department 2018),	Prior to construction, construction, prior to operations and operations.	Confirm OCMRP meets requirements of CRPAR (2018). Confirm submission to Department and Certifier no later than 6 weeks before commencement of operations. Confirm OCMRP requires compliance reports to be publicly available after Department Submission. Confirm notification is provided, to Department and Certifier, 7 days prior to compliance report becoming publicly available.	Copy of the submitted OCMRP. Record of notified date of operation commencement. Correspondence with ER demonstrating submission of OCMRP. Correspondence from ER prior to implementation of OCMRP that plan is consistent with CoC. Correspondence with Department and Certifier submitting OCMRP. Copy of completed compliance reports. Copy of notification to DPE and Certifier that compliance reports will be publicly available. Record date of compliance reporting publication.
CIS	the Planning Secretary may approve a request for ongoing operational compliance reports to be ceased, where it has been demonstrated to the Planning Secretary's satisfaction that an operational compliance report has demonstrated operational compliance.	At all times	rui teletetice:	rui lelelelice.
C16	Independent Environmental Audit No later one month before the date notified for the commencement of construction and operation, an Independent Audit Program prepared in accordance with the Independent Audit Post Approval Requirements (Department 2018) must be submitted to the Department and the Certifying Authority.	1 month before commencement of operations	Confirm IAP is prepared in accordance with IAPAR (Department 2018). Confirm submission of IAPAR to Department and Certifying Authority. Confirm timing of submission is no later than 1 month before the notified date for the commencement of operations.	Copy of submitted IAP. Correspondence with ER demonstrating submission of IAP. Correspondence with ER prior to implementation of IAP that plan is consistent with CoC. Record of notified date of operations commencement. Copy of correspondence demonstrating submission of the IAP to Department and Certifying Authority.
C17	Independent Audits of the development must be carried out in accordance with: (a)the Independent Audit Program submitted to the Department and the Certifying Authority under condition C16 of this consent; and (b)the requirements for an Independent Audit Methodology and Independent Audit Report in the Independent Audit Post Approval Requirements (Department 2018).	Construction and operation	Confirm Independent Audits are carried out in accordance with the Independent Audit Program and the IAPAR.	Copy of completed IEA.

C18	In accordance with the specific requirements in the Independent Audit Post Approval Requirements (Department 2018), the Applicant must: (a)review and respond to each Independent Audit Report prepared under Condition C17 of this consent; (b)submit the response to the Department and the Certifying Authority; and (c)make each Independent Audit Report and response to it publicly available no later than 60 days after submission to the Department and notify the Department in writing at least 7 days before this is done.	Construction and operation	Confirm IEA have been reviewed and responded to. Confirm submission of IEA response to Department and Certifier. Confirm Department is notified of audit report publication 7 days prior to being made publicly available. Confirm IEA is made publicly available no later than 60 days after submission.	Copy of completed IEA. Copy of IEA response. Correspondence showing that the IEA to the Independent Audit has been submitted to both the Department and the Certifier. Correspondence showing notification to DPE of audit report publication at least 7 days prior to being made publicly available. Availability of audit report on project website. Record of date of audit report publication on website.
C19	Notwithstanding the requirements of the Independent Audit Post Approval Requirements (Department 2018), the Planning Secretary may approve a request for ongoing operational audits to be ceased, where it has been demonstrated to the Planning Secretary's satisfaction that an audit has demonstrated operational compliance.	Construction and operation	For reference.	For reference.
C20	Monitoring and Environmental Audits Any condition of this consent that requires the carrying out of monitoring or an environmental audit, whether	At all times	For reference.	For reference.
020	directly or by way of a plan, strategy or program, is taken to be a condition requiring monitoring or an environmental audit under Division 9.4 of Parl 9 of the EP&A Act. This includes conditions in respect of incident notification, reporting and response, non-compliance notification, compliance reporting and independent auditing. Note:For the purposes of this condition, as set out in the EP&A Act, "monitoring' is monitoring of the development to provide data on compliance with the consent or on the environmental impact of the development, and an "environmental audit" is a periodic or particular documented evaluation of the development to provide information on compliance with the consent or the environmental management or impact of the development.	A Circumos		
	Access to Information			
C21	At least 48 hours before the commencement of construction until the completion of all works under this consent, the Applicant must: (a) make the following information and documents (as they are obtained or approved) publicly available on its website: (l) the documents referred to in Condition A3 of this consent and the final, approved revised Development Layout Drawings, Stormwater Design Drawings, Landscape Drawings and Architectural Drawings for the development; (ii) all current statutory approvals for the development; (iii) all current statutory approvals for the development if the construction, operation or decommissioning of the development is to be staged; (iv) the proposed staging plans for the development if the construction, operation or decommissioning of the development is to be staged; (iv) pringular reporting on the environmental performance of the development in accordance with the reporting requirements in any plans or programs approved under the conditions of this consent; (vii) a comprehensive summary of the monitoring results of the development, reported in accordance with the specifications in any conditions of this consent, or any approved plans and programs; (viii) a comprehensive summary of the monitoring results of the development, reported in accordance with the specifications in any conditions of this consent, or any approved plans and programs; (viii) a complaints register, updated monthly; (xi) the Compliance Reporting of the development; (xi) a complaints register, updated monthly; (xi) the Compliance Reporting of the development; (xii) audit reports prepared as part of any Independent Audit of the development and the Applicant's response to the recommendations in any audit report; (xiii) audit reports prepared as part of any Independent Audit of the development and the Applicant's response to the recommendations in any audit report; (xiii) audit reports prepared as part of any Independent Audit of the development and the Applicant's response to the recommendations in	Prior to construction until the completion of all works	Periodic review of public website for currency of approvals, documentation, strategies and plans, reports, monitoring results, staging summary, contact details, complaints register, audit reports, response to audit recommendations, other matters required by the Planning Secretary. Review of directions provided by the Secretary.	Publication of required information on project website.

SSD-7709-Mod-1 (Building Height Increase). Determined 24/12/2020 SSD-7709-Mod-2. Determined 30/09/2021.